

Summary of submission (EP-473/2013/A)

Submission of Layout Plans

EP's Condition 2.5: The Permit Holder shall, no later than 2 weeks before the commencement of construction of the Project, deposit four hard copies and one electronic copy of location plan(s) of the Project with a scale of 1:1000 or other appropriate scale as agreed with the Director. The plans shall include the details the works boundaries, works areas, vertical and horizontal alignments of the roads and any other major facilities; and the locations of key environmental mitigation measures.

Table of Summary for Submission

Requirements of Condition 2.5	EP required detail	Layout Details			
of EP-473/2013/A	Er required detail	Detail	Reference No.	Scale	Remarks
	Works Boundaries & Works Areas	Whole Works Area	60335576/C5B/C00/1000	A1 1:7000	Scale Not in 1:1000. For Indication of following layouts location Only
		Portion I, II & 1A	60335576/C5B/C00/1031B	A1 1:1000	
		Portion III, IV, V, VI & VII	60335576/C5B/C00/1032A	A1 1:1000	
		Portion VI, VII, VIII, IX, X, XI & XIII	60335576/C5B/C00/1033A	A1 1:1000	
		Portion XI, XII, XIII, XIV, XV, XVI, XVII, XVIII, XVII, XVI, XV	60335576/C5B/C00/1034B	A1 1:1000	
		Portion XI	60335576/C5B/C00/1035A	A1 1:1000	
		Bridge B1 (Horizontal)	60335576/C5B/BB1/2301B	A2 1:1000	
1) Scale of 1:1000 or other		Bridge B1 (Vertical)	60335576/C5B/BB1/2304A		
appropriate scale as agreed with the Director;		Bridge B1 (Vertical)	60335576/C5B/BB1/2305A	A2 1:1000	
2) The details of the works		Bridge B1 (Vertical)	60335576/C5B/BB1/2306A		
boundaries, works areas, vertical and horizontal alignments of the roads		Bridge B2 (Horizontal & Vertical)	60335576/C5B/BC1/2351B	A2 1:1000	
and any other major facilities		Bridge C1 (Horizontal & Vertical)	60335576/C5B/BC1/2401D	A2 1:1000	
	Vertical and Horizontal Alignments of the Roads and any other major	Bridge C2 (Horizontal & Vertical)	60335576/C5B/BC2/2451D	A2 1:1000	
	facilities	Bridge C3 (Horizontal & Vertical)	60335576/C5B/BC3/2501D	A2 1:1000	
		Bridge C4 (Horizontal & Vertical)	60335576/C5B/BC3/2551D	A2 1:1000	
		Bridge D1 & E1 (Horizontal & Vertical)	60335576/C5B/BC3/2601C	A2 1:1000	
		Bridge D2 (Horizontal & Vertical)	60335576/C5B/BC3/2651B	A2 1:1000	
		Bridge E2 (Horizontal & Vertical)	60335576/C5B/BC3/2701D	A2 1:1000	
		Bridge E3 (Horizontal & Vertical)	60335576/C5B/BC3/2751D	A2 1:1000	
		Bridge E4 (Horizontal & Vertical)	60335576/C5B/BC3/2801D	A2 1:1000	

Summary of submission (EP-473/2013/A)

Submission of Layout Plans

EP's Condition 2.5: The Permit Holder shall, no later than 2 weeks before the commencement of construction of the Project, deposit four hard copies and one electronic copy of location plan(s) of the Project with a scale of 1:1000 or other appropriate scale as agreed with the Director. The plans shall include the details the works boundaries, works areas, vertical and horizontal alignments of the roads and any other major facilities; and the locations of key environmental mitigation measures.

Table of Summary for Submission

Requirements of Condition 2.5	EP required detail	Layout Details					
of EP-473/2013/A	Er required detail	Detail	Reference No.	Scale	Remarks		
3) The locations of key environmental	mitigation measures:						
		60335	60335576/C5B/C00/6021A	A2 1:1000	This layout indicates no barriers		
			60335576/C5B/C00/6022	A2 1:1000			
			60335576/C5B/C00/6023	A2 1:1000			
a) Traffic Noise Mitigation	Permanent Noise Barriers for	Locations of Types of Permanent Noise Barriers	60335576/C5B/C00/6024B	A2 1:1000			
(EP Condition 2.9)	traffic noise mitigation		60335576/C5B/C00/6025A	A2 1:1000			
			60335576/C5B/C00/6026A	A2 1:1000			
			60335576/C5B/C00/6027	A2 1:1000			
			60335576/C5B/C00/6028	A2 1:1000			
b) Mitigations of Cultural Heritage Imp	pact ((EP Condition 2.10 & 2.11)						
			60335576/C5B/C00/1002	A2 1:1000			
7.0 FF 0 11/5 F	Locations of condition survey and vibration impact assessment.		60335576/C5B/C00/1003	A2 1:1000	FI 31 not within works		
i) Condition Survey and Vibration Impact Assessment		Location of HFL05, FL02, FL04, FL24, FL27 and FL36 to be conducted	60335576/C5B/C00/1004	A2 1:1000			
			A2 1:1000]			
			60335576/C5B/C00/1009	A2 1:1000	-		
ii) Photographic and cartographic records of FL19							
c) Mitigations of Ecological Impacts (E	EP Condition 2.12 & 13))						
i) Maintain 10 m wide vegetated buffer for Siu Hang San Tsuen Stream and stream fauna, the hydrological linkage between the stream and the Ng Tung River	Not Within Works Area of ND/2019/05						
			60335576/C5B/C00/1031B A1 1:1000				
ii) To minimise adverse impacts on habitats of ecological importance in the vicinity of the Project, 2m high solid dull green site barrier fences shall be erected around all active works areas	2.4m high dull green site barrier fences	will be erected. Actual locations are	60335576/C5B/C00/1032A	A1 1:1000			
	shown on the layouts.		60335576/C5B/C00/1033A	A1 1:1000			
			60335576/C5B/C00/1034B	A1 1:1000			

Summary of submission (EP-473/2013/A)

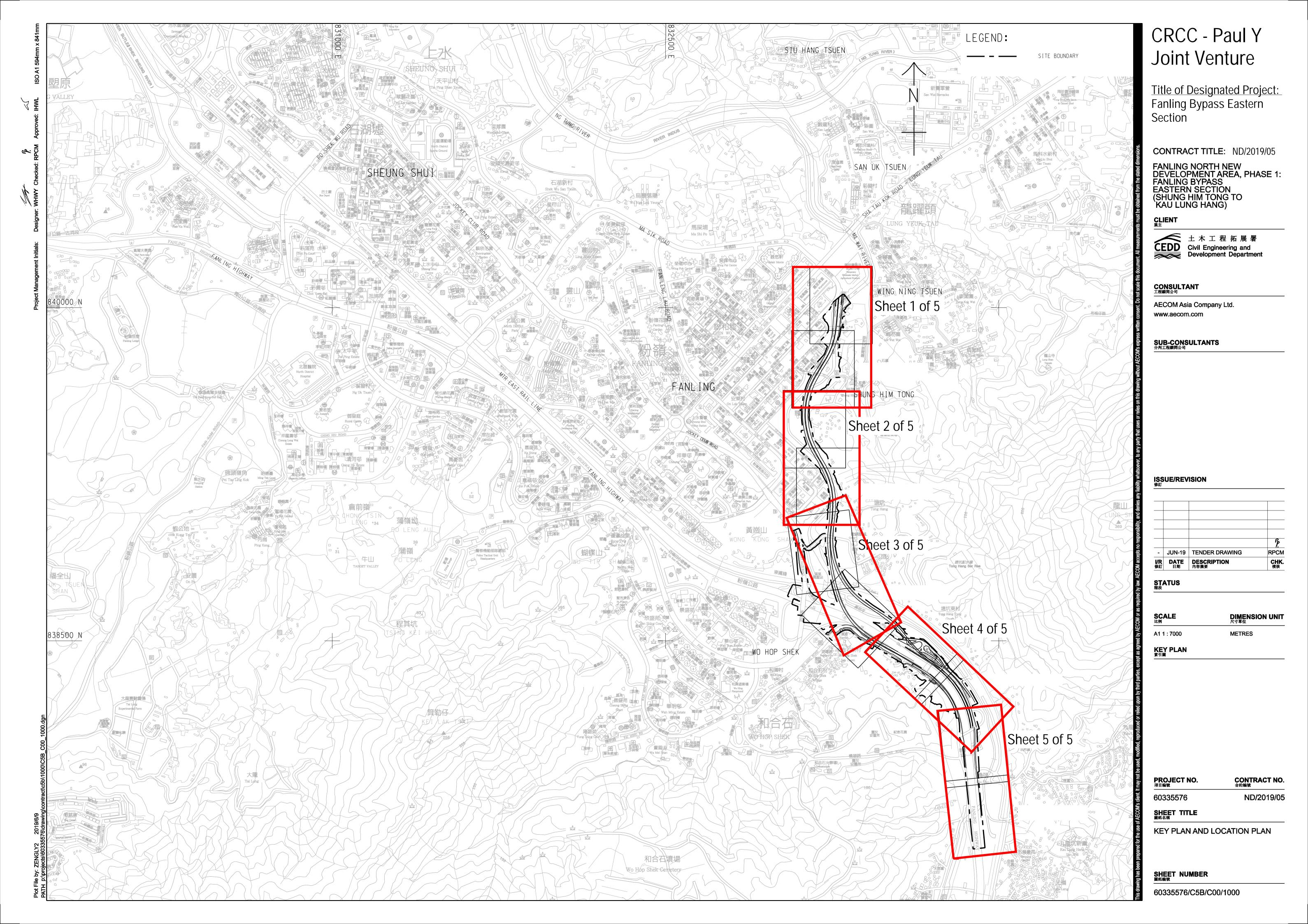
Submission of Layout Plans

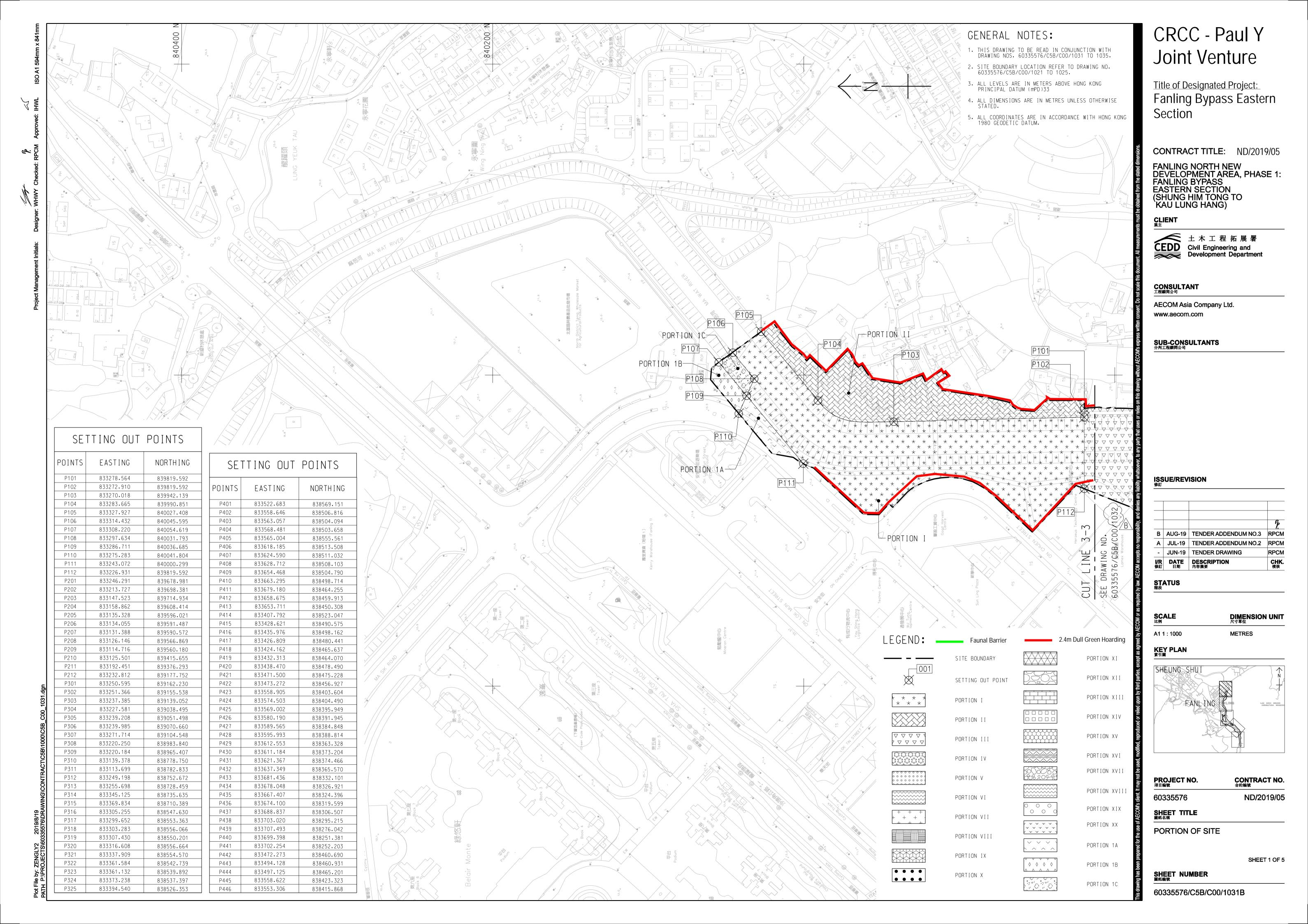
EP's Condition 2.5: The Permit Holder shall, no later than 2 weeks before the commencement of construction of the Project, deposit four hard copies and one electronic copy of location plan(s) of the Project with a scale of 1:1000 or other appropriate scale as agreed with the Director. The plans shall include the details the works boundaries, works areas, vertical and horizontal alignments of the roads and any other major facilities; and the locations of key environmental mitigation measures.

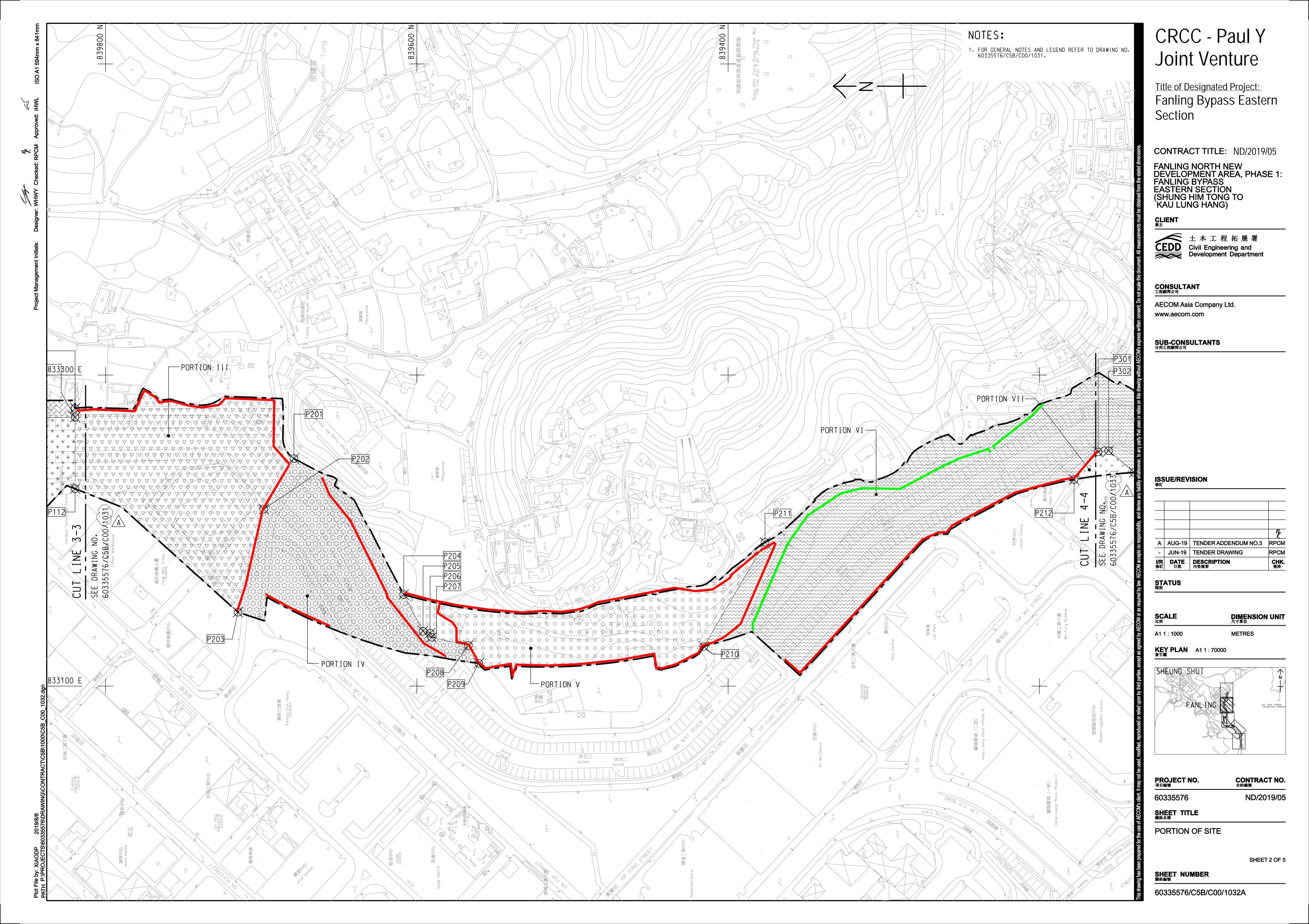
Table of Summary for Submission

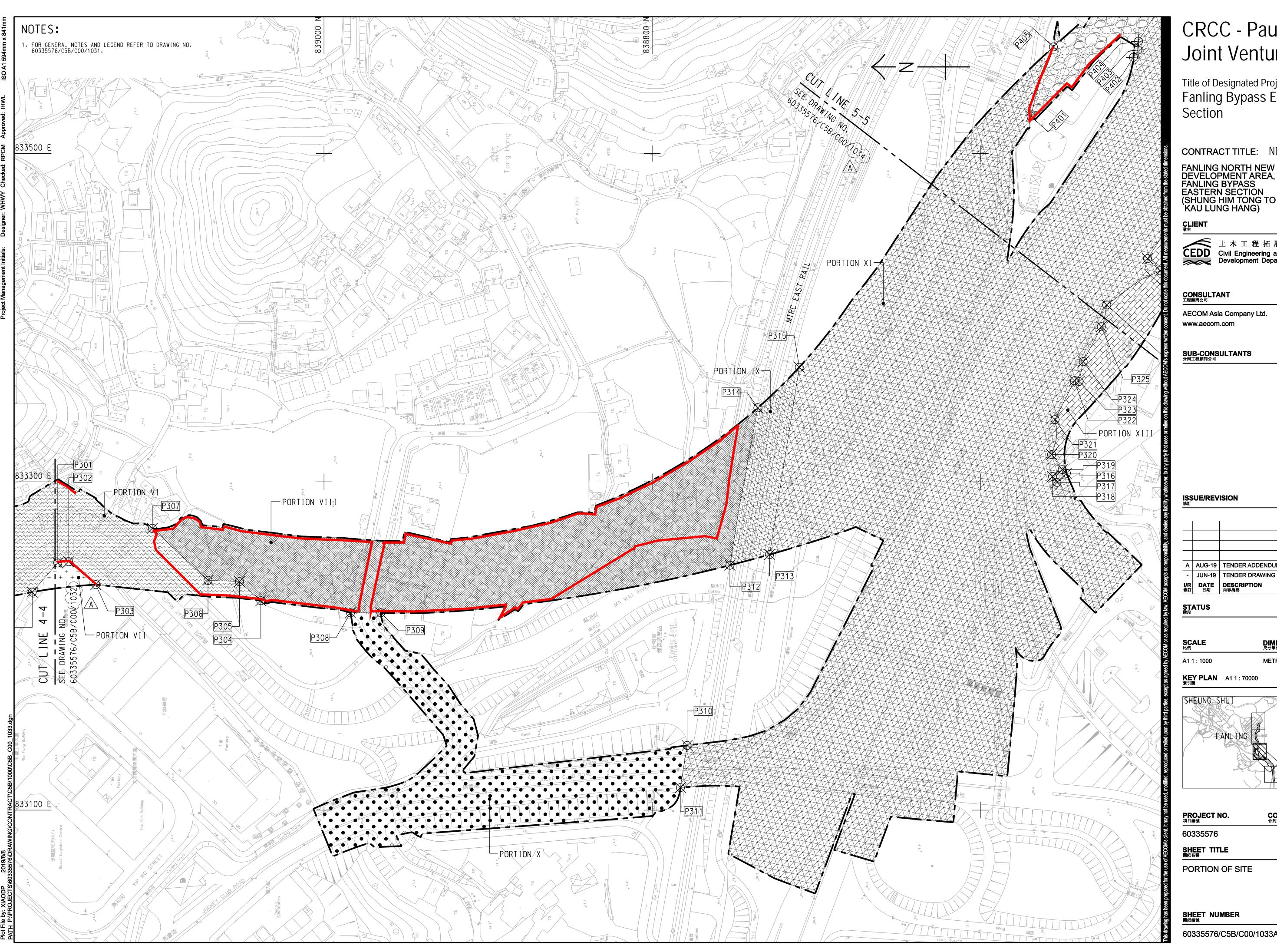
Requirements of Condition 2.5	EP required detail	Layout Details					
of EP-473/2013/A	Er roquiroù dotair	Detail	Reference No.	Scale	Remarks		
d) Mitigations of Ecological impacts (Figure 13.15c of EIA report)							
			60335576/C5B/C00/1032A	A1 1:1000			
Solid faunal barriers adjacent to active works areas during construction phase of the Project	Locations of Solid Faunal Barriers		60335576/C5B/C00/1034B	A1 1:1000	Faunal barrier indicated in Fig. 13.15c not Within Works Area of ND/2019/05 will not be erected.		
e) Low Noise Road Surfacing for Traff	ic Noise Mitigation (Section 4.8.2 and A	Appendix 4.16 of EIA report)					
			60335576/C5B/C00/1221B	A2 1:1000			
			60335576/C5B/C00/1222	A2 1:1000			
			60335576/C5B/C00/1223	A2 1:1000			
			60335576/C5B/C00/1224	A2 1:1000			
Roads with a speed greater than 70	Areas of low noise road surfacing		60335576/C5B/C00/1225C	A2 1:1000			
km/h with Low noise road surfacing	Areas or low hoise road surfacing		60335576/C5B/C00/1226B	A2 1:1000			
			60335576/C5B/C00/1227B	A2 1:1000			
			60335576/C5B/C00/1228B	A2 1:1000			
			60335576/C5B/C00/1229B	A2 1:1000			
			60335576/C5B/C00/1230	A2 1:1000			

Layouts for "Works Boundaries and Works Areas" and "Locations of 2.4m high dull green site barrier fences and Solid Faunal Barriers"









Title of Designated Project: Fanling Bypass Eastern

CONTRACT TITLE: ND/2019/05

FANLING NORTH NEW
DEVELOPMENT AREA, PHASE 1:
FANLING BYPASS
EASTERN SECTION
(SHUNG HIM TONG TO
KAU LUNG HANG)

上木工程拓展署
Civil Engineering and
Development Department

AECOM Asia Company Ltd.

SUB-CONSULTANTS 分判工程顧問公司

ISSUE/REVISION 修訂

A AUG-19 TENDER ADDENDUM NO.3 RPCM

DIMENSION UNIT 尺寸單位 **METRES**

KEY PLAN A1 1:70000 索引圖

SHEUNG SHUI

PROJECT NO. ^{項目編號}

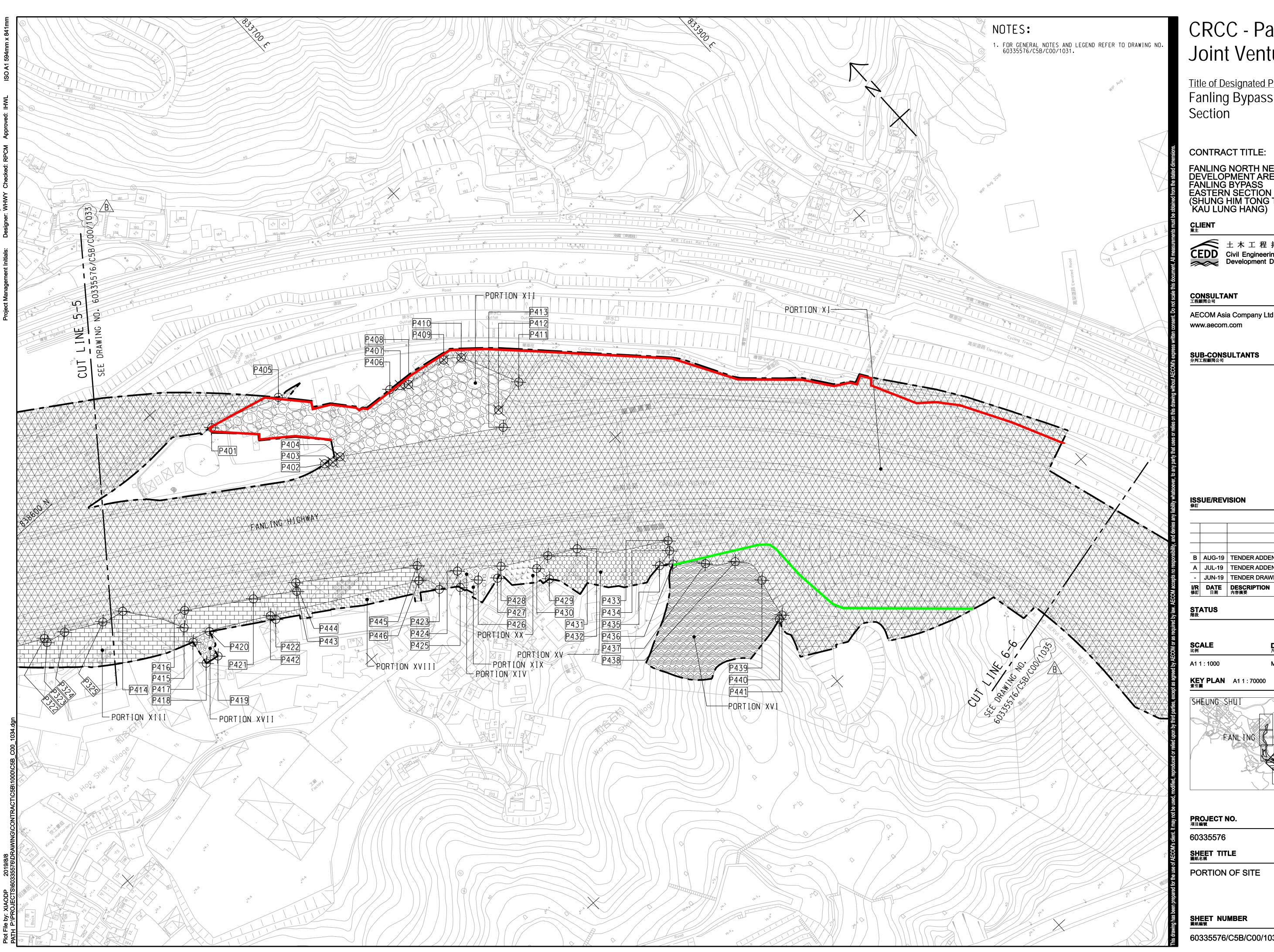
60335576

ND/2019/05

CONTRACT NO. ^{合約編號}

SHEET 3 OF 5

60335576/C5B/C00/1033A



Title of Designated Project:
Fanling Bypass Eastern Section

CONTRACT TITLE: ND/2019/05

FANLING NORTH NEW
DEVELOPMENT AREA, PHASE 1:
FANLING BYPASS
EASTERN SECTION
(SHUNG HIM TONG TO
KAU LUNG HANG)



上木工程拓展署
Civil Engineering and Development Department

CONSULTANT 工程顧問公司

AECOM Asia Company Ltd.

www.aecom.com

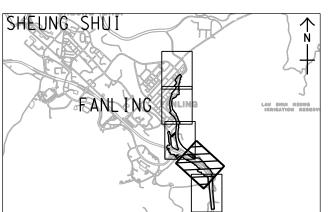
SUB-CONSULTANTS 分判工程顧問公司

			P
В	AUG-19	TENDER ADDENDUM NO.3	RPCN
Α	JUL-19	TENDER ADDENDUM NO.2	RPCM
-	JUN-19	TENDER DRAWING	RPCM
			1

DIMENSION UNIT 尺寸單位

METRES

KEY PLAN A1 1:70000 索引圖



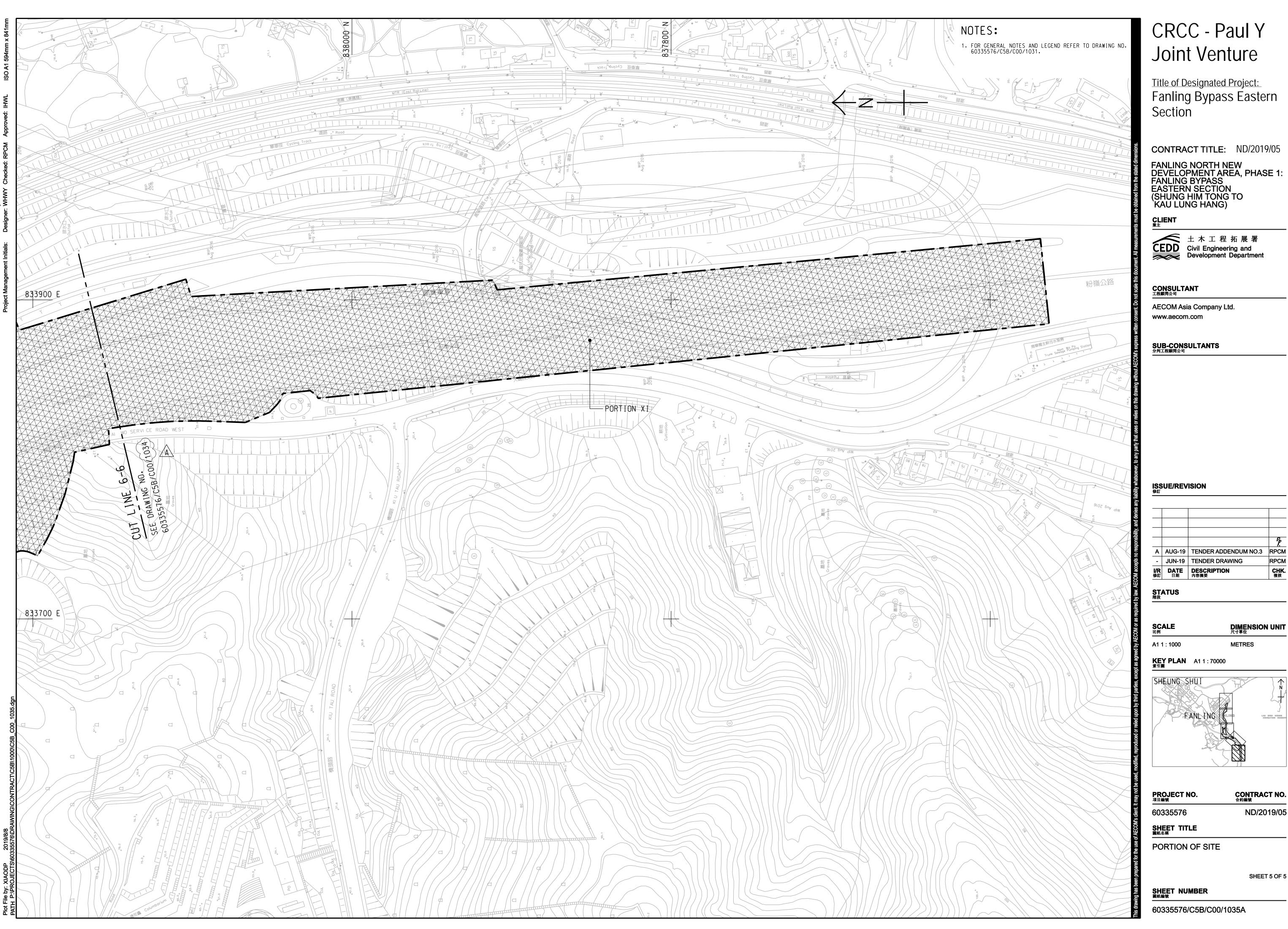
CONTRACT NO. ^{合約編號} ND/2019/05

SHEET TITLE 圖紙名稱

PORTION OF SITE

SHEET 4 OF 5

60335576/C5B/C00/1034B



Title of Designated Project: Fanling Bypass Eastern

CONTRACT TITLE: ND/2019/05

FANLING NORTH NEW
DEVELOPMENT AREA, PHASE 1:
FANLING BYPASS
EASTERN SECTION
(SHUNG HIM TONG TO
KAU LUNG HANG)



上木工程拓展署
Civil Engineering and
Development Department

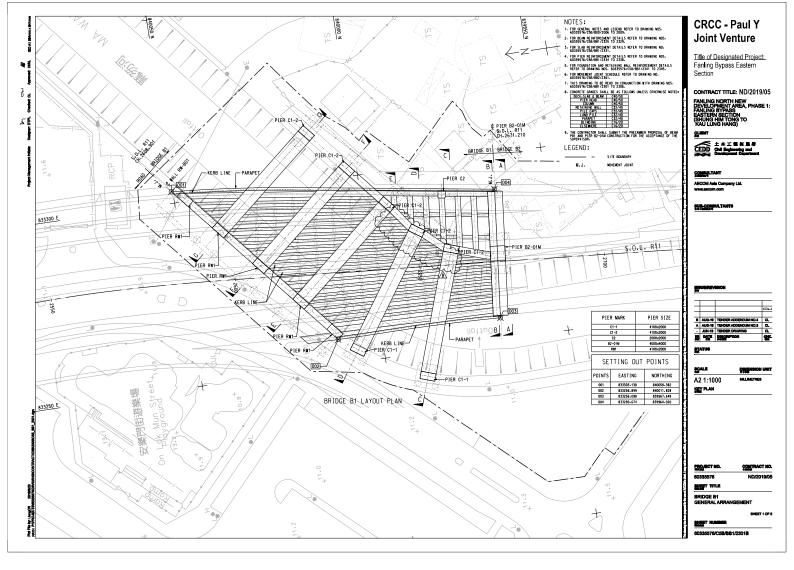
DIMENSION UNIT 尺寸單位

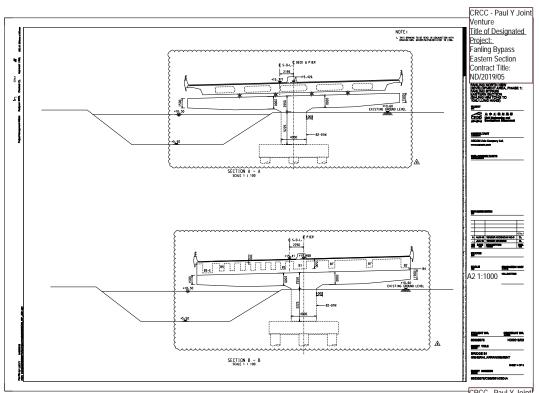
CONTRACT NO. ^{合約編號}

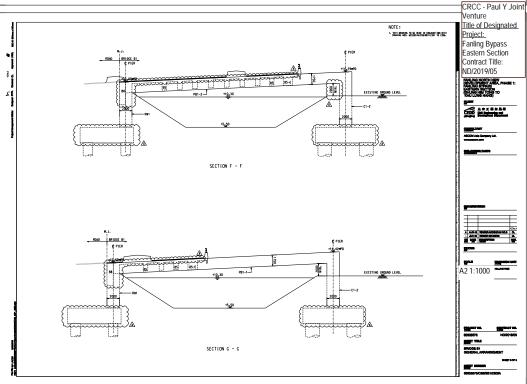
ND/2019/05

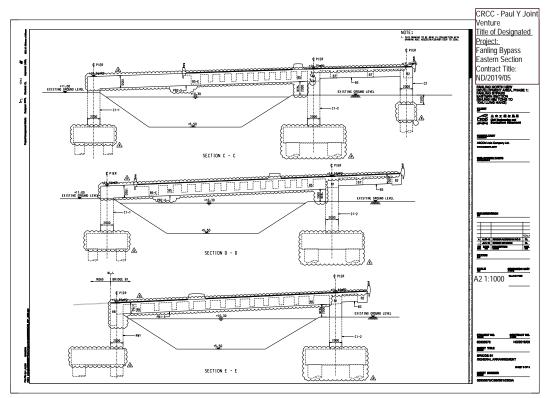
SHEET 5 OF 5

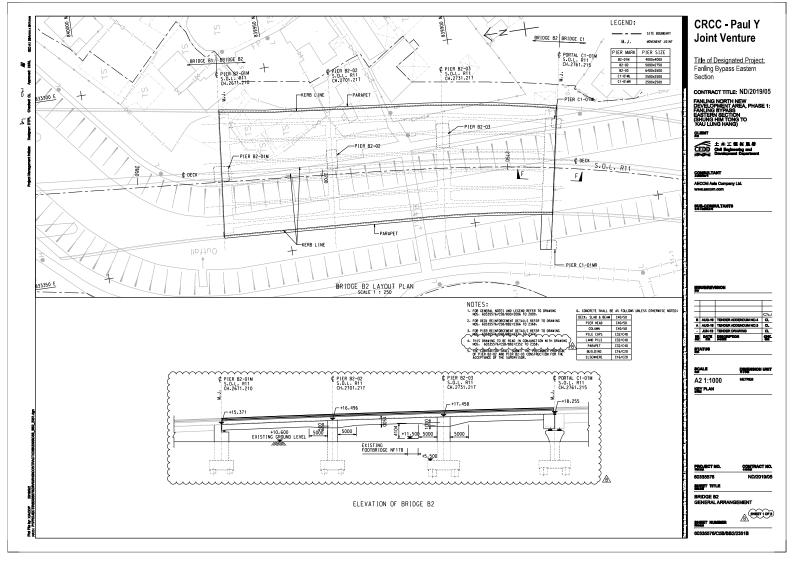
Layouts for "Vertical and Horizontal Alignments of the
Roads and any other major facilities"

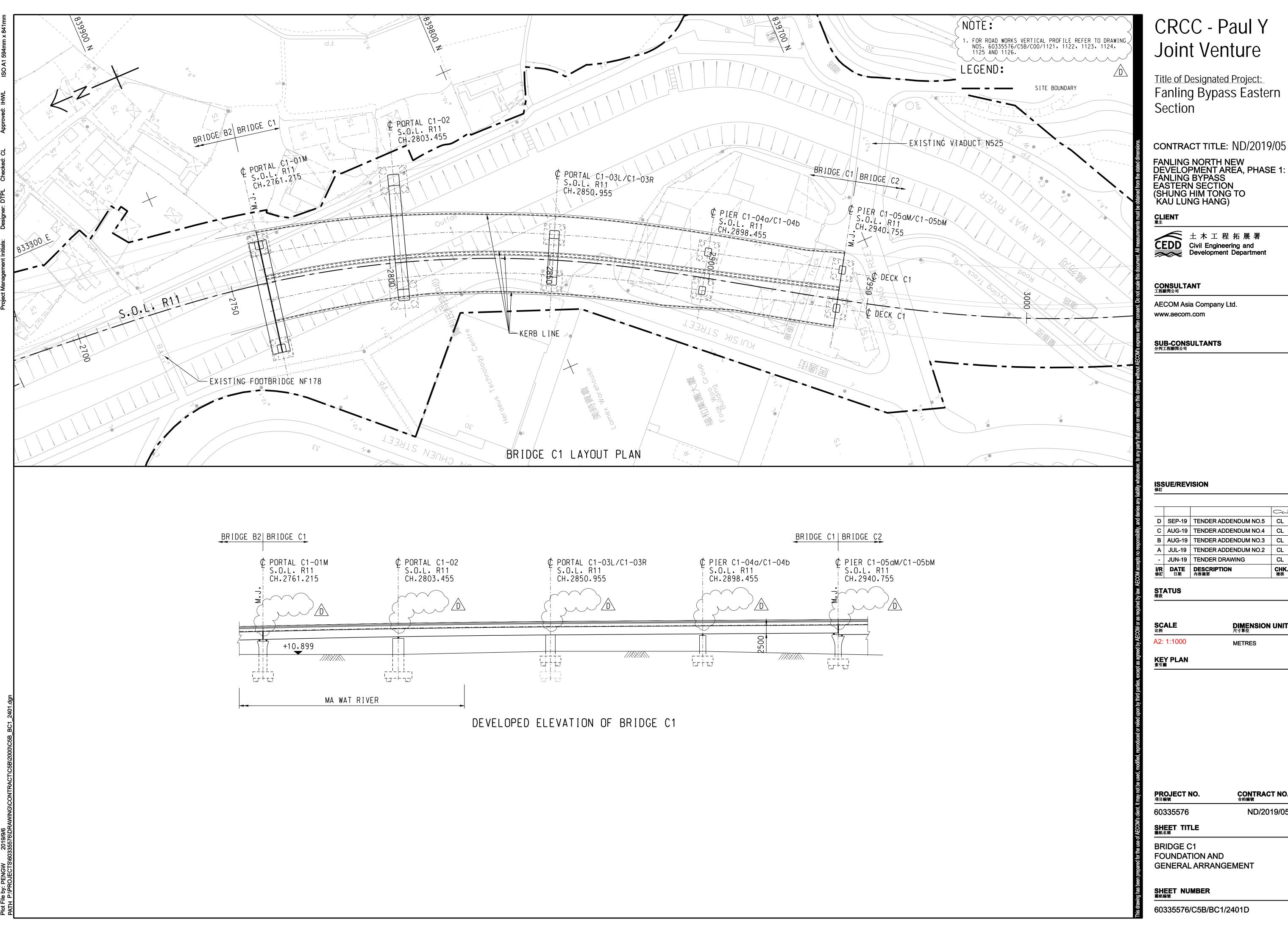












FOUNDATION AND GENERAL ARRANGEMENT

ND/2019/05

SHEET TITLE 圖紙名稱

CONTRACT NO. ^{合約編號} PROJECT NO. 項目編號

METRES

DIMENSION UNIT 尺寸單位

JUN-19 TENDER DRAWING I/R DATE DESCRIPTION 内容摘要

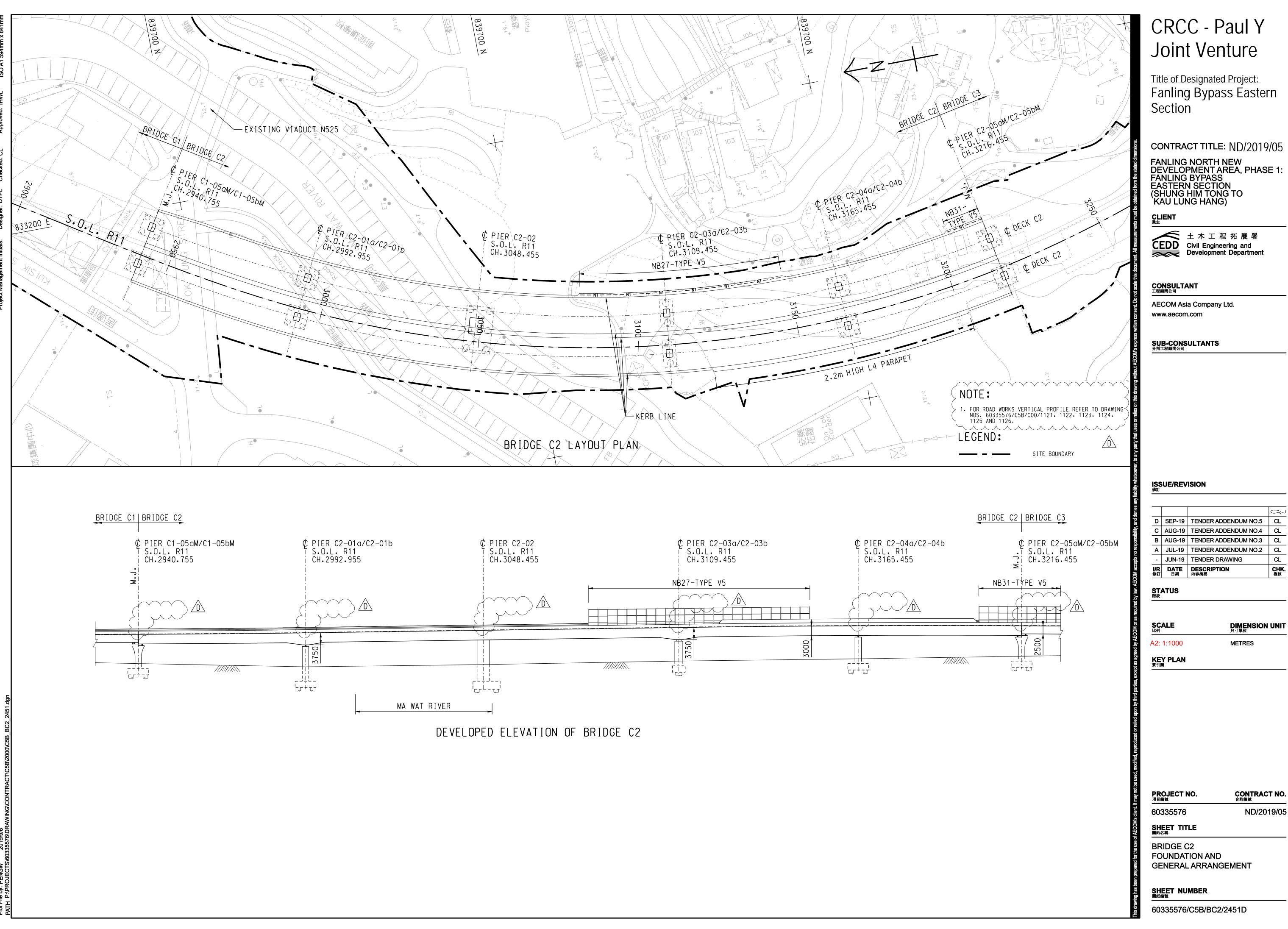
D | SEP-19 | TENDER ADDENDUM NO.5 | CL

SUB-CONSULTANTS 分判工程顧問公司

AECOM Asia Company Ltd.

上木工程拓展署
Civil Engineering and Development Department

FANLING NORTH NEW
DEVELOPMENT AREA, PHASE 1:
FANLING BYPASS
EASTERN SECTION
(SHUNG HIM TONG TO
KAU LUNG HANG)



60335576/C5B/BC2/2451D

SHEET NUMBER 圖紙編號

FOUNDATION AND GENERAL ARRANGEMENT

ND/2019/05

CL

CHK. 複核

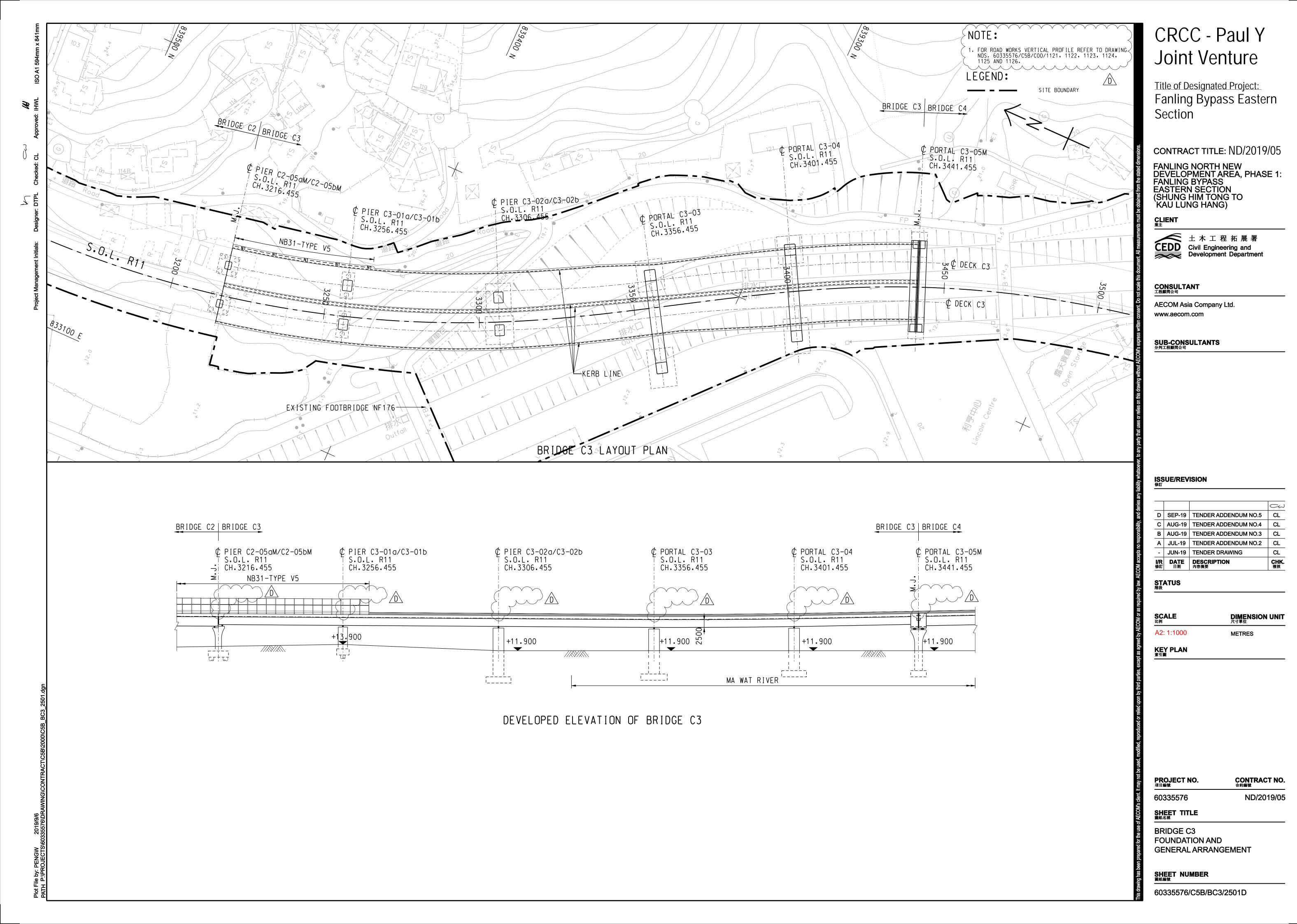
DIMENSION UNIT 尺寸單位

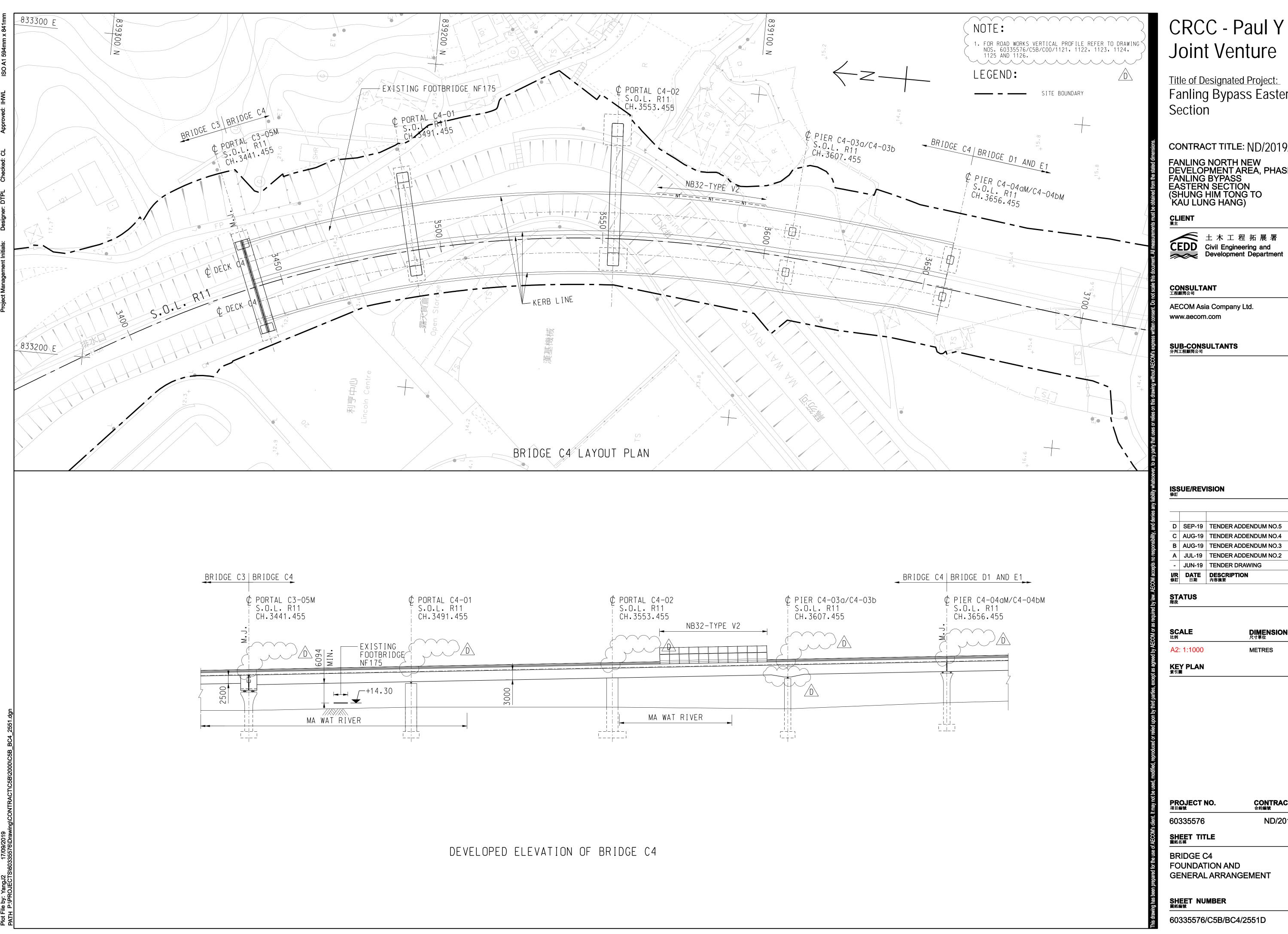
CONTRACT NO. ^{合約編號}

METRES

SHEET TITLE 圖紙名稱

BRIDGE C2





60335576/C5B/BC4/2551D

SHEET NUMBER 圖紙編號

FOUNDATION AND GENERAL ARRANGEMENT

ND/2019/05

CONTRACT NO. ^{合約編號}

SHEET TITLE 圖紙名稱

DIMENSION UNIT 尺寸單位 **METRES**

I/R 修訂	DATE 日期	DESCRIPTION 內容摘要	CI 複
-	JUN-19	TENDER DRAWING	C
Α	JUL-19	TENDER ADDENDUM NO.2	C
В	AUG-19	TENDER ADDENDUM NO.3	С
С	AUG-19	TENDER ADDENDUM NO.4	C
D	SEP-19	TENDER ADDENDUM NO.5	C

SUB-CONSULTANTS 分判工程顧問公司

AECOM Asia Company Ltd.

CONSULTANT 工程顧問公司

上木工程拓展署
Civil Engineering and Development Department

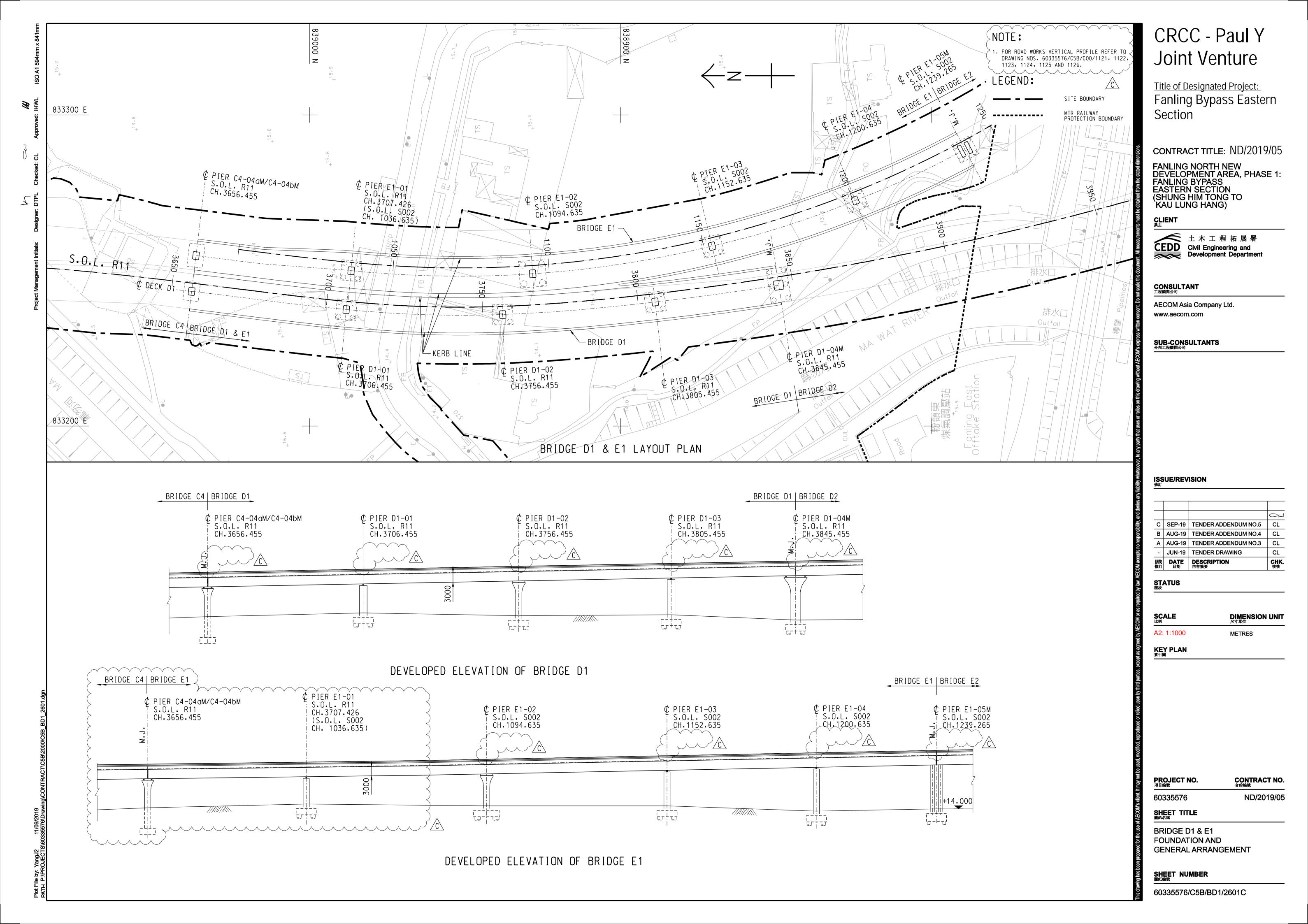


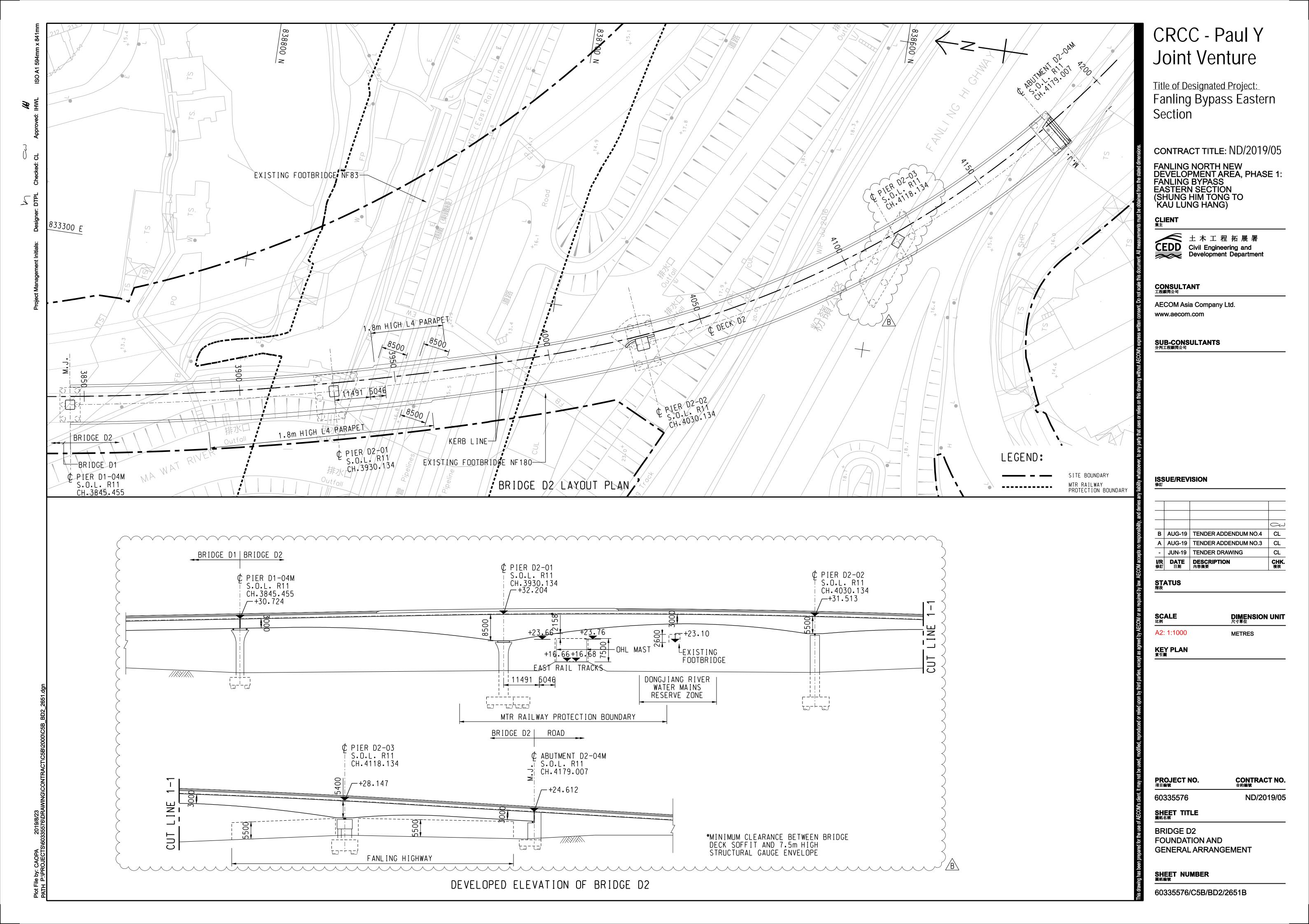
FANLING NORTH NEW
DEVELOPMENT AREA, PHASE 1:
FANLING BYPASS
EASTERN SECTION
(SHUNG HIM TONG TO
KAU LUNG HANG)

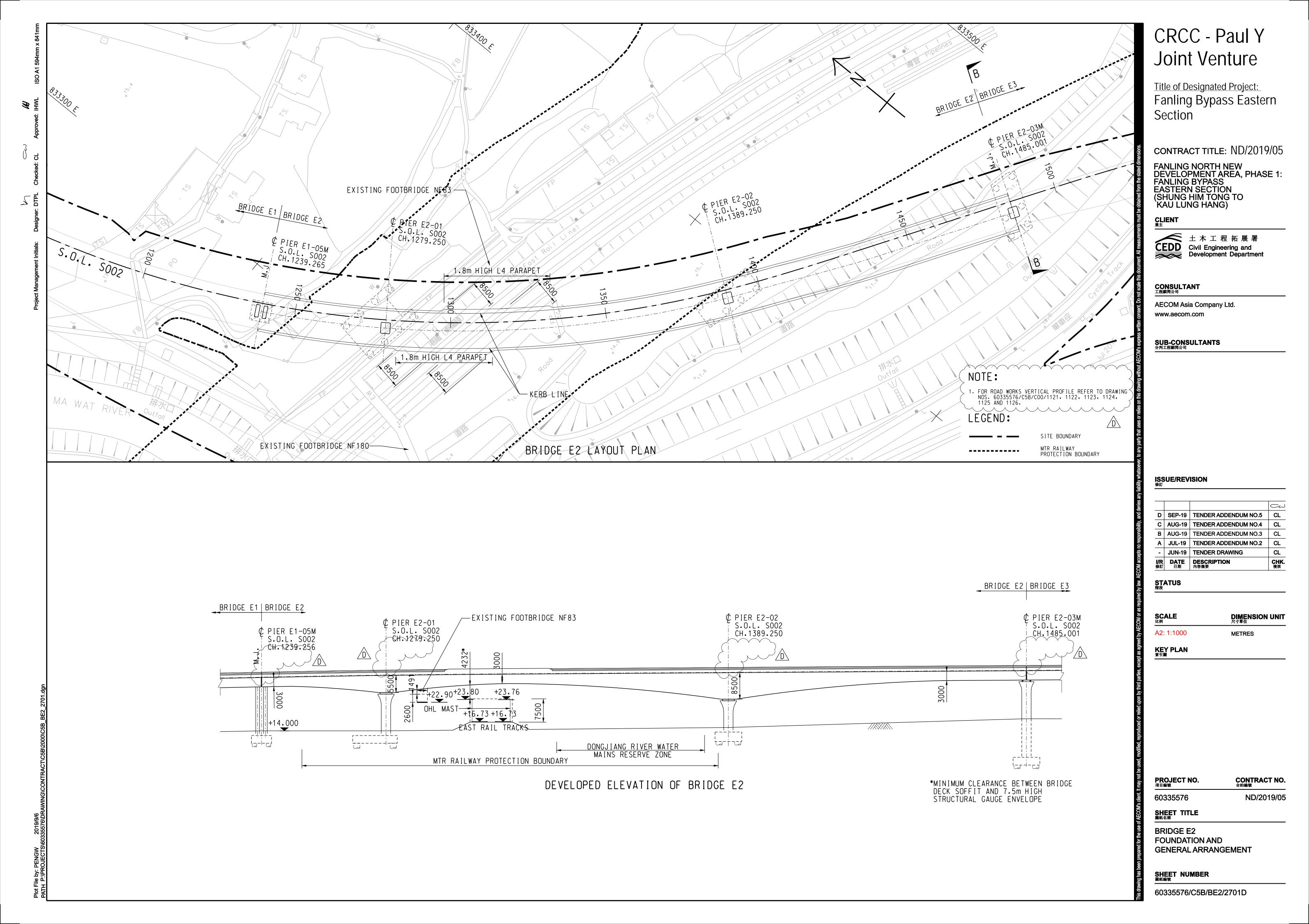
CONTRACT TITLE: ND/2019/05

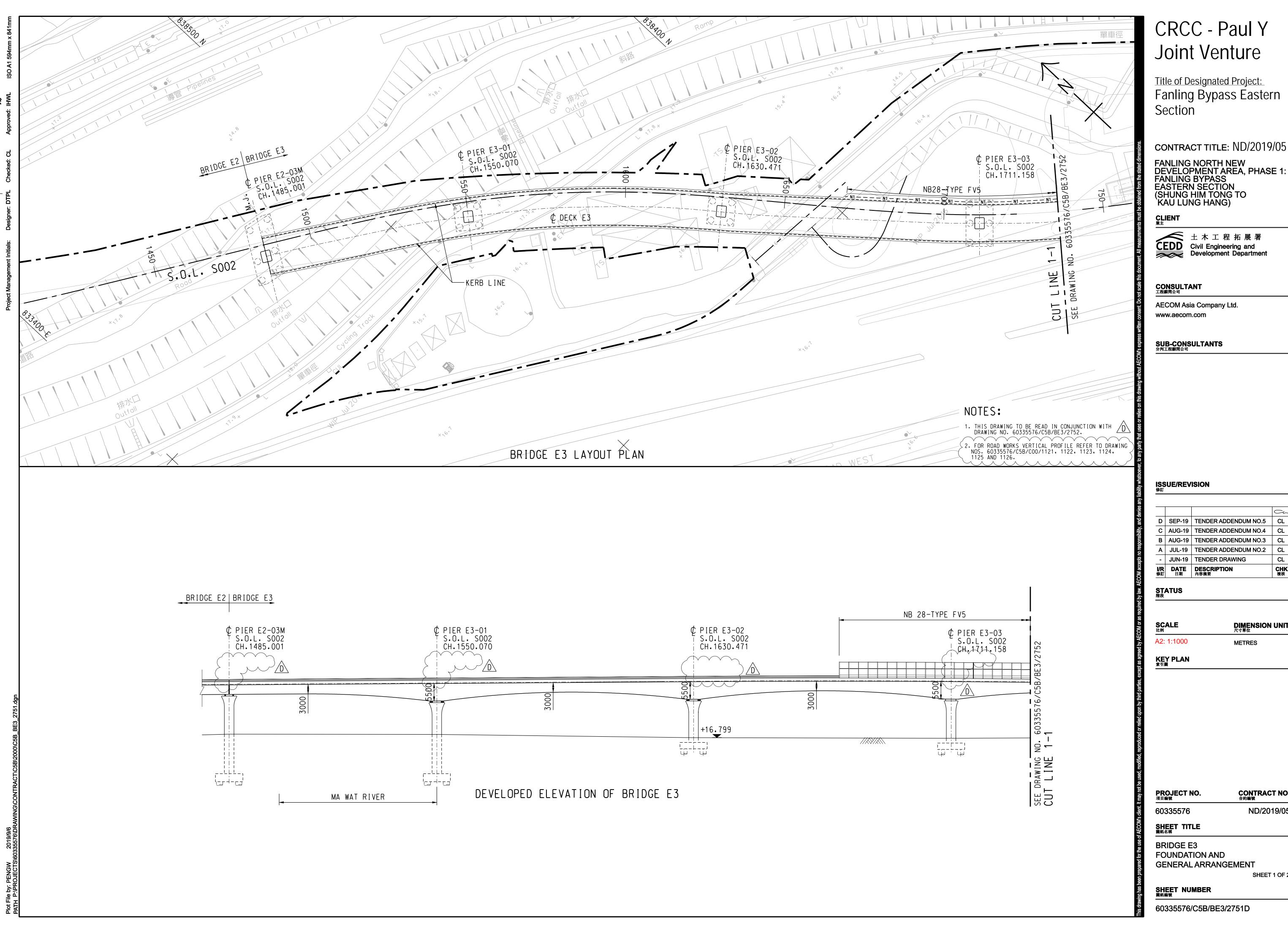
Fanling Bypass Eastern Section

Joint Venture Title of Designated Project:









Title of Designated Project: Fanling Bypass Eastern Section

CONTRACT TITLE: ND/2019/05

FANLING NORTH NEW
DEVELOPMENT AREA, PHASE 1:
FANLING BYPASS
EASTERN SECTION
(SHUNG HIM TONG TO
KAU LUNG HANG)

上木工程拓展署
Civil Engineering and Development Department

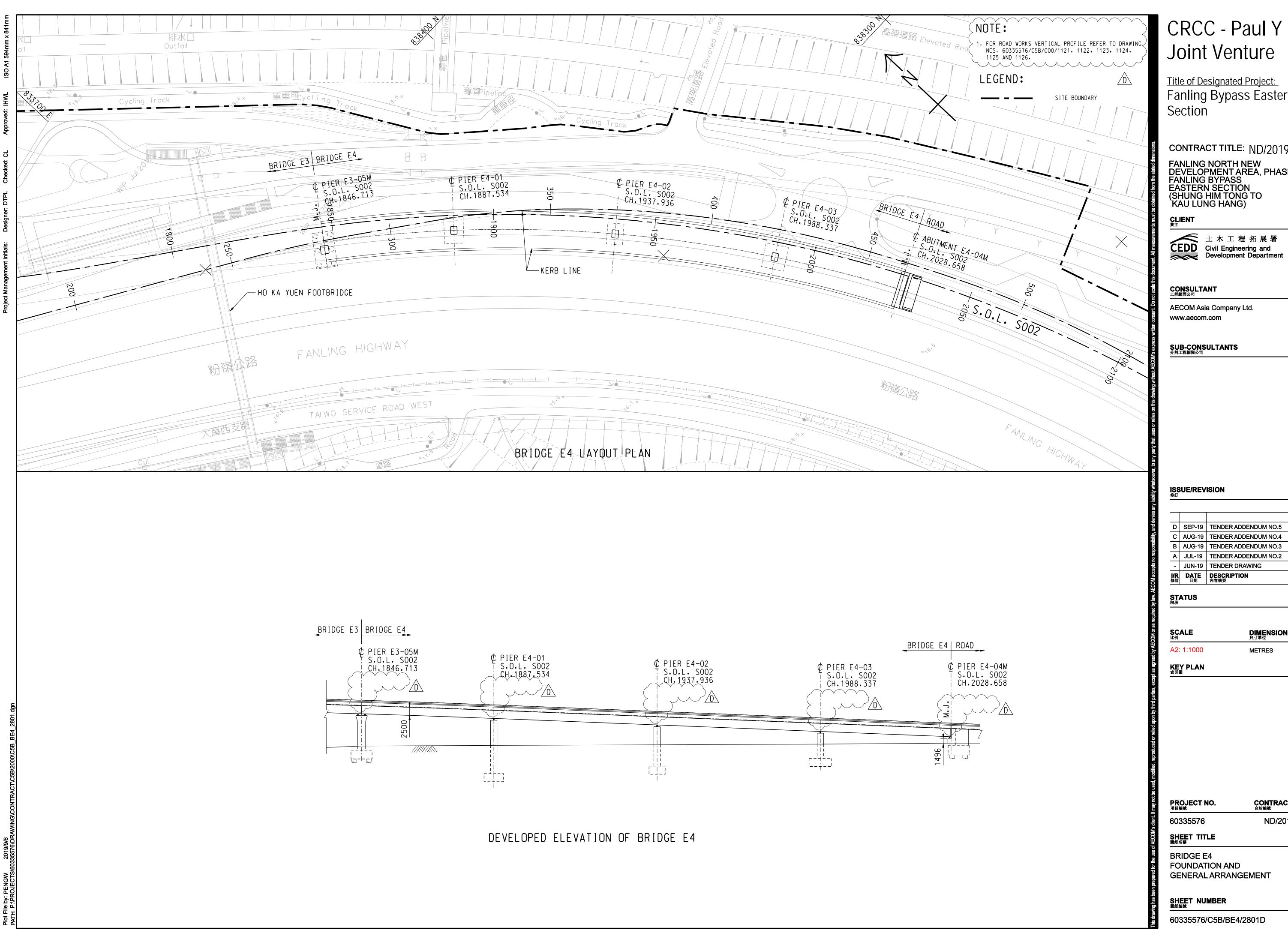
DIMENSION UNIT 尺寸單位

CONTRACT NO. ^{合約編號}

ND/2019/05

SHEET 1 OF 2

METRES



60335576/C5B/BE4/2801D

SHEET NUMBER 圖紙編號

FOUNDATION AND GENERAL ARRANGEMENT

SHEET TITLE 圖紙名稱

ND/2019/05

PROJECT NO. 項目編號

CONTRACT NO. ^{合約編號}

D SEP-19 TENDER ADDENDUM NO.5 CL C AUG-19 TENDER ADDENDUM NO.4 CL B AUG-19 TENDER ADDENDUM NO.3 CL A JUL-19 TENDER ADDENDUM NO.2 CL JUN-19 TENDER DRAWING I/R DATE DESCRIPTION 内容摘要

DIMENSION UNIT 尺寸單位

METRES

SUB-CONSULTANTS 分判工程顧問公司

AECOM Asia Company Ltd. www.aecom.com

CONSULTANT 工程顧問公司

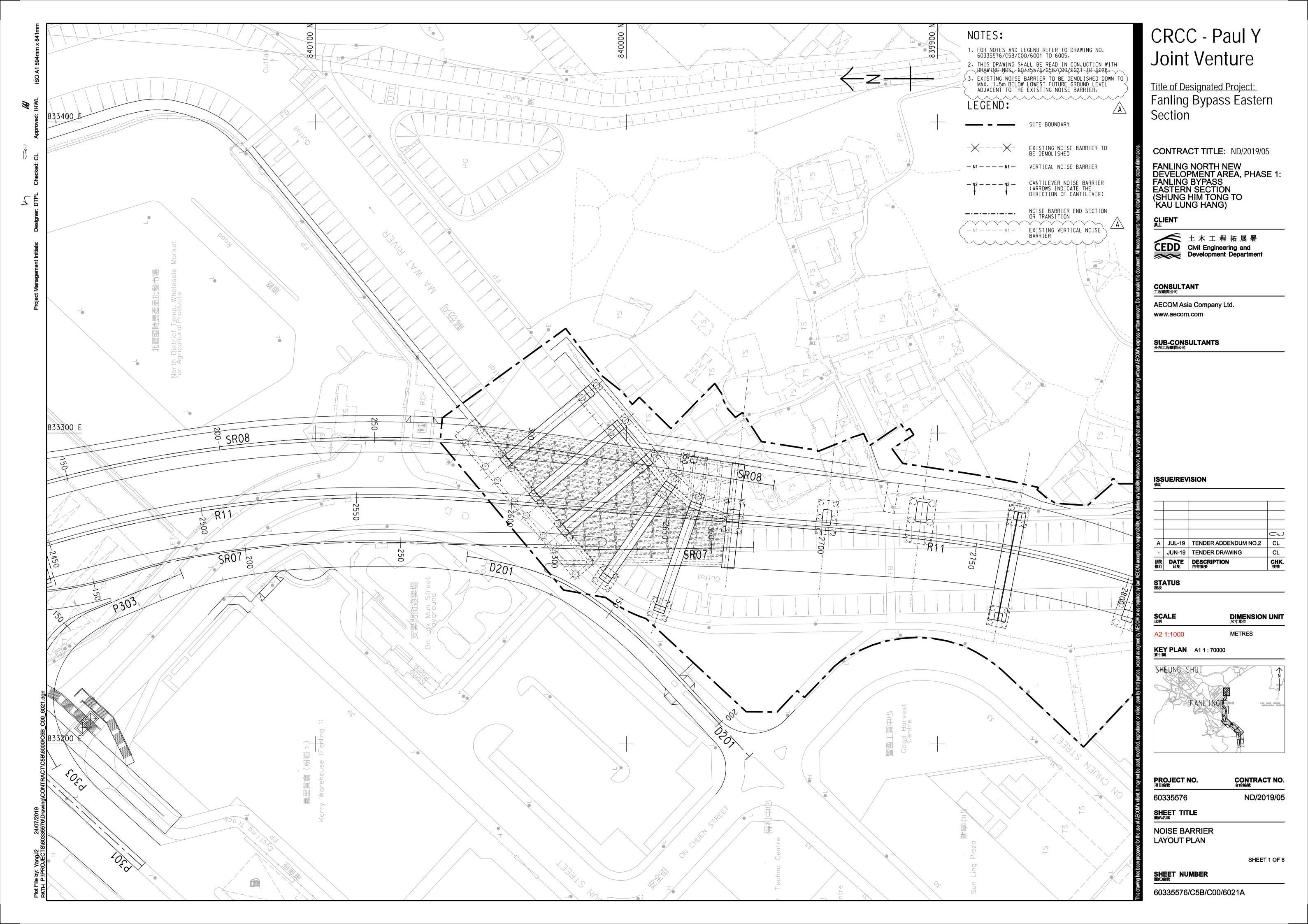
FANLING NORTH NEW
DEVELOPMENT AREA, PHASE 1:
FANLING BYPASS
EASTERN SECTION
(SHUNG HIM TONG TO
KAU LUNG HANG)

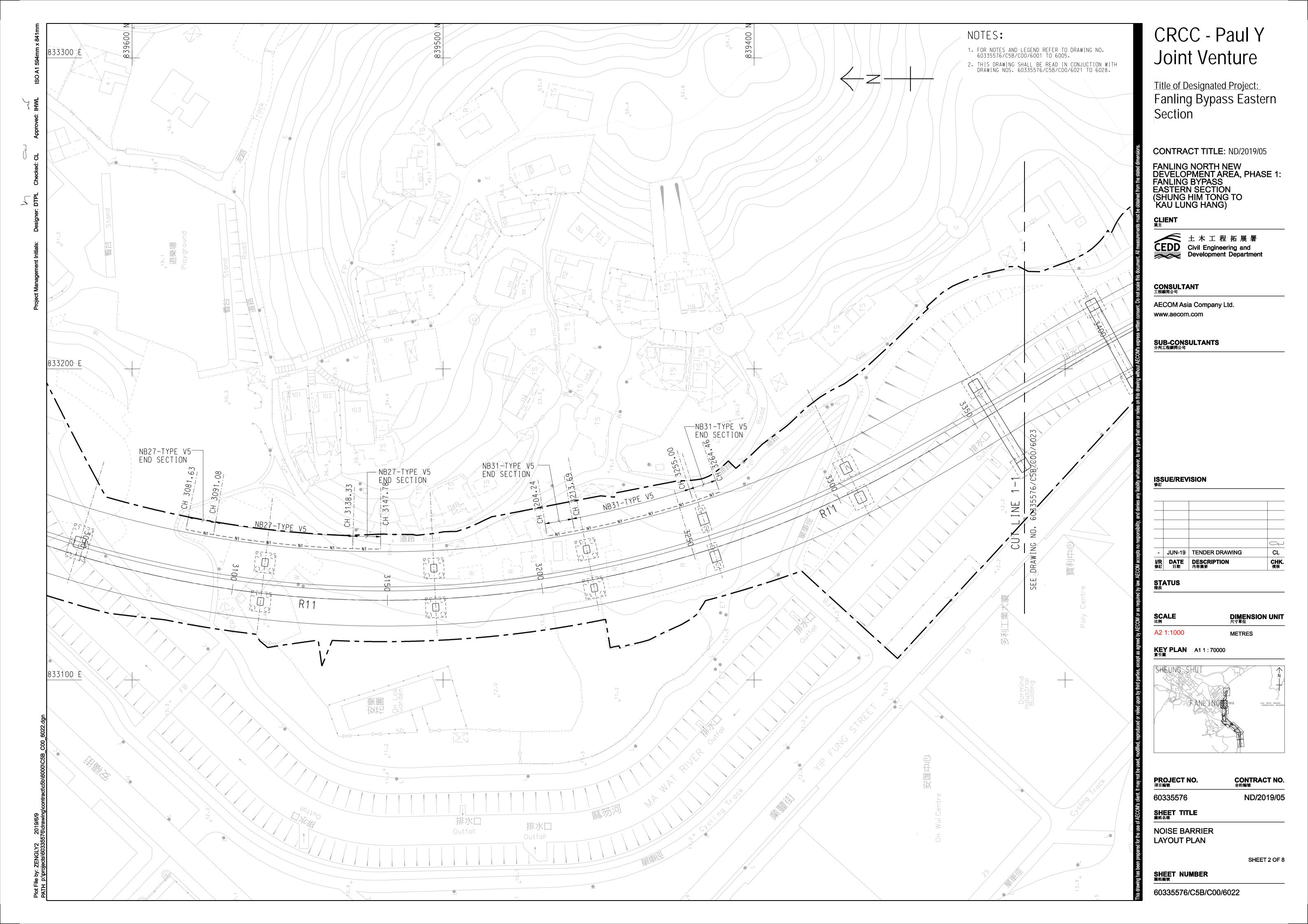
CONTRACT TITLE: ND/2019/05

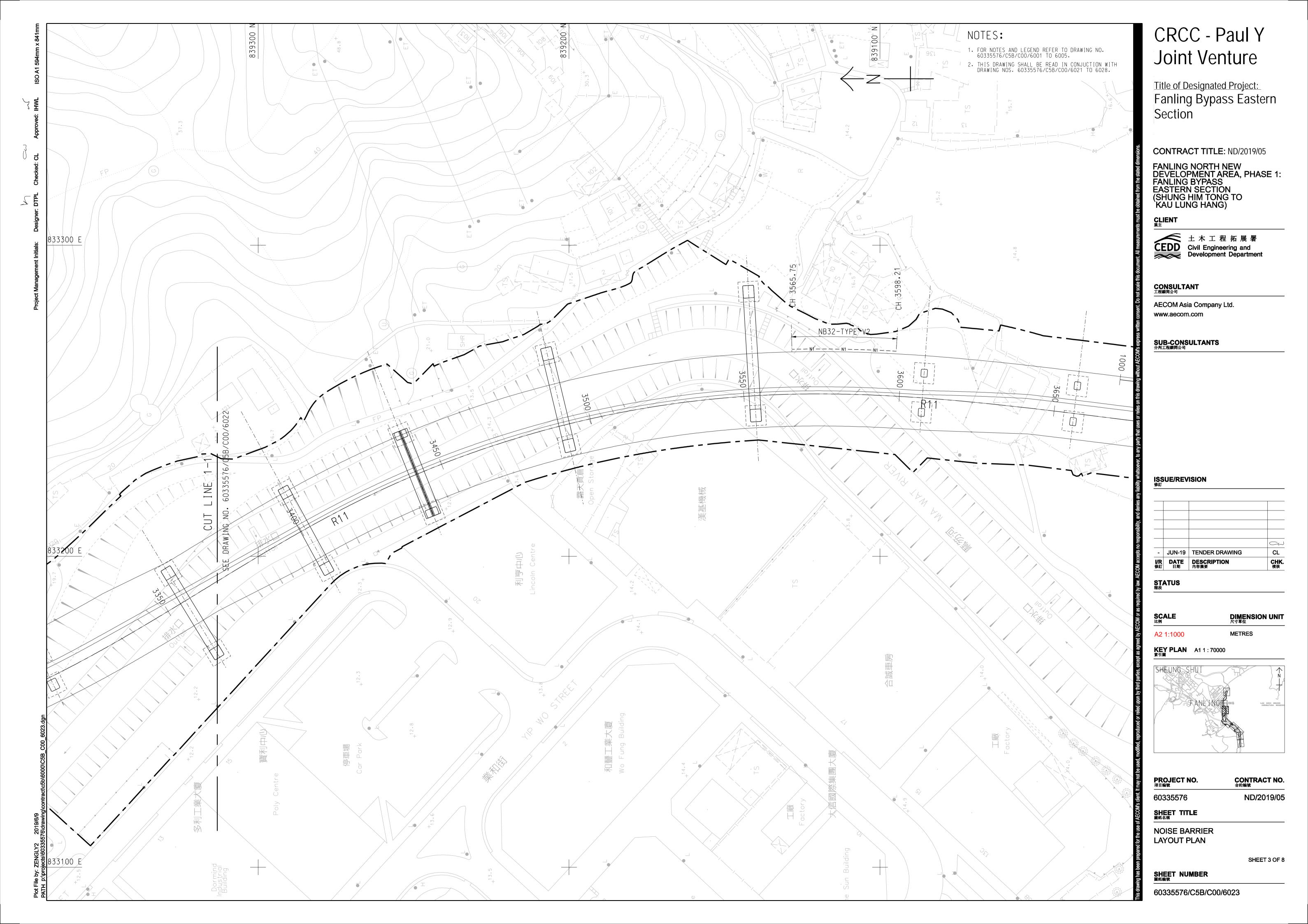
Fanling Bypass Eastern

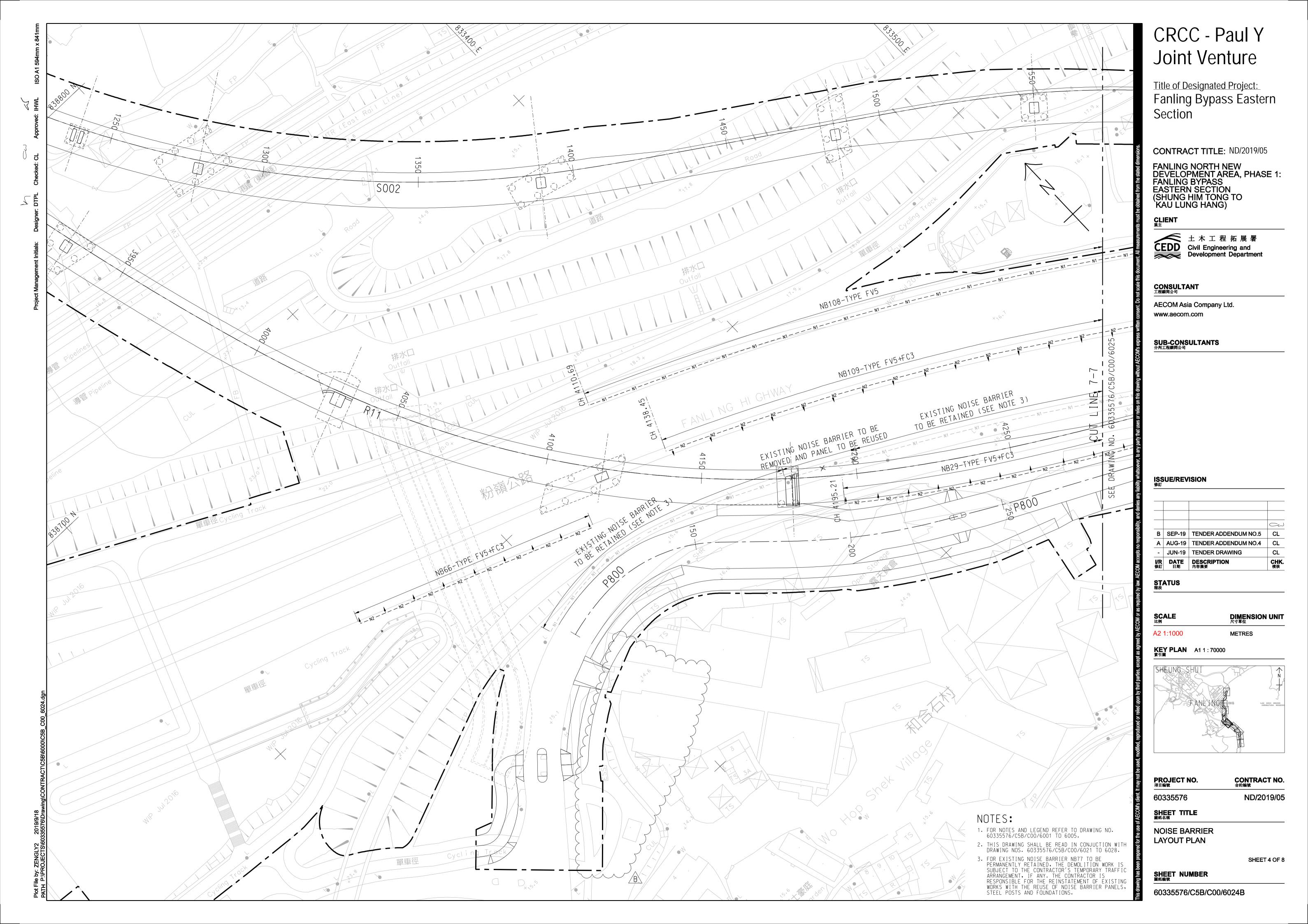
Title of Designated Project:

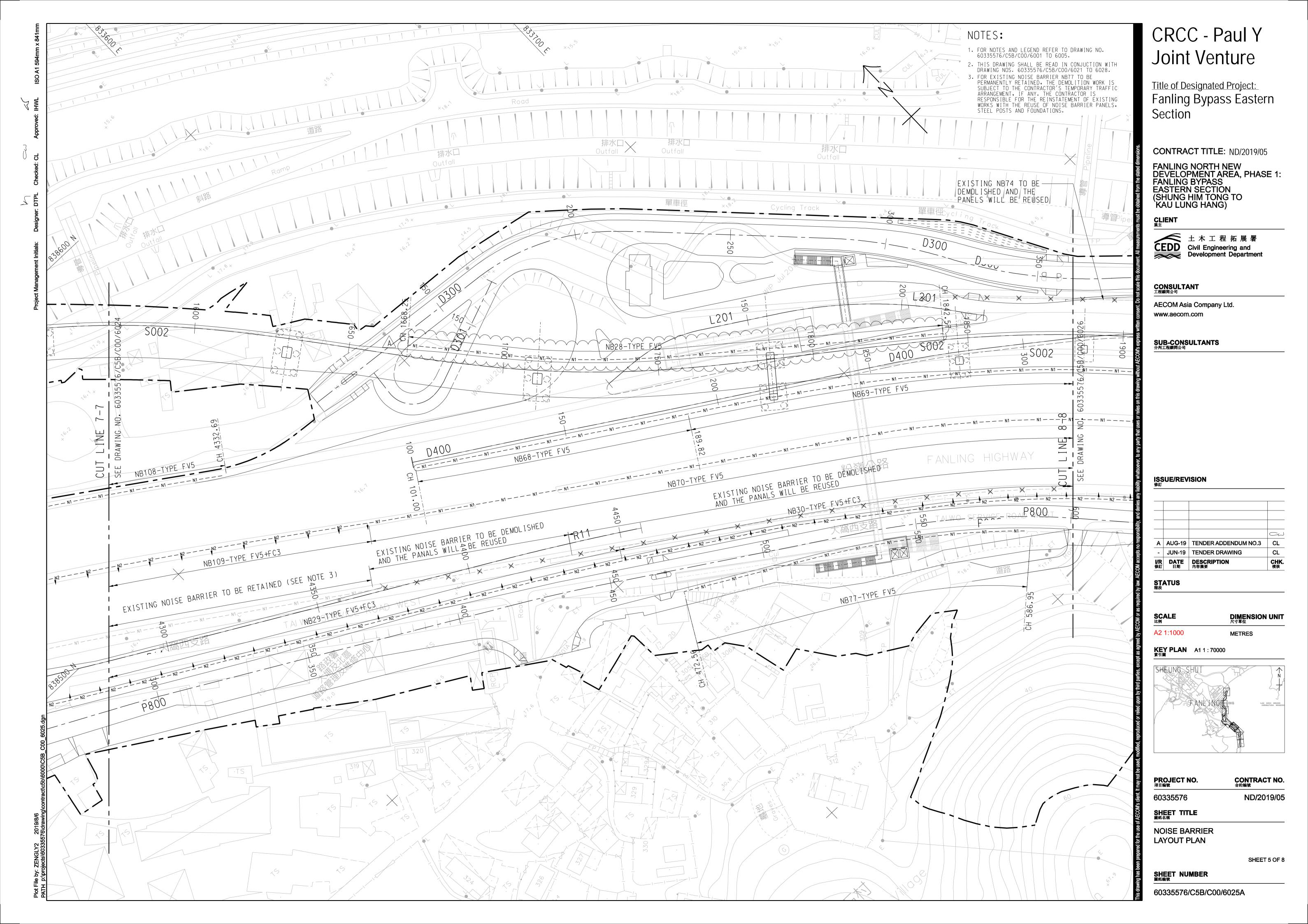
CRCC - Paul Y Joint Venture

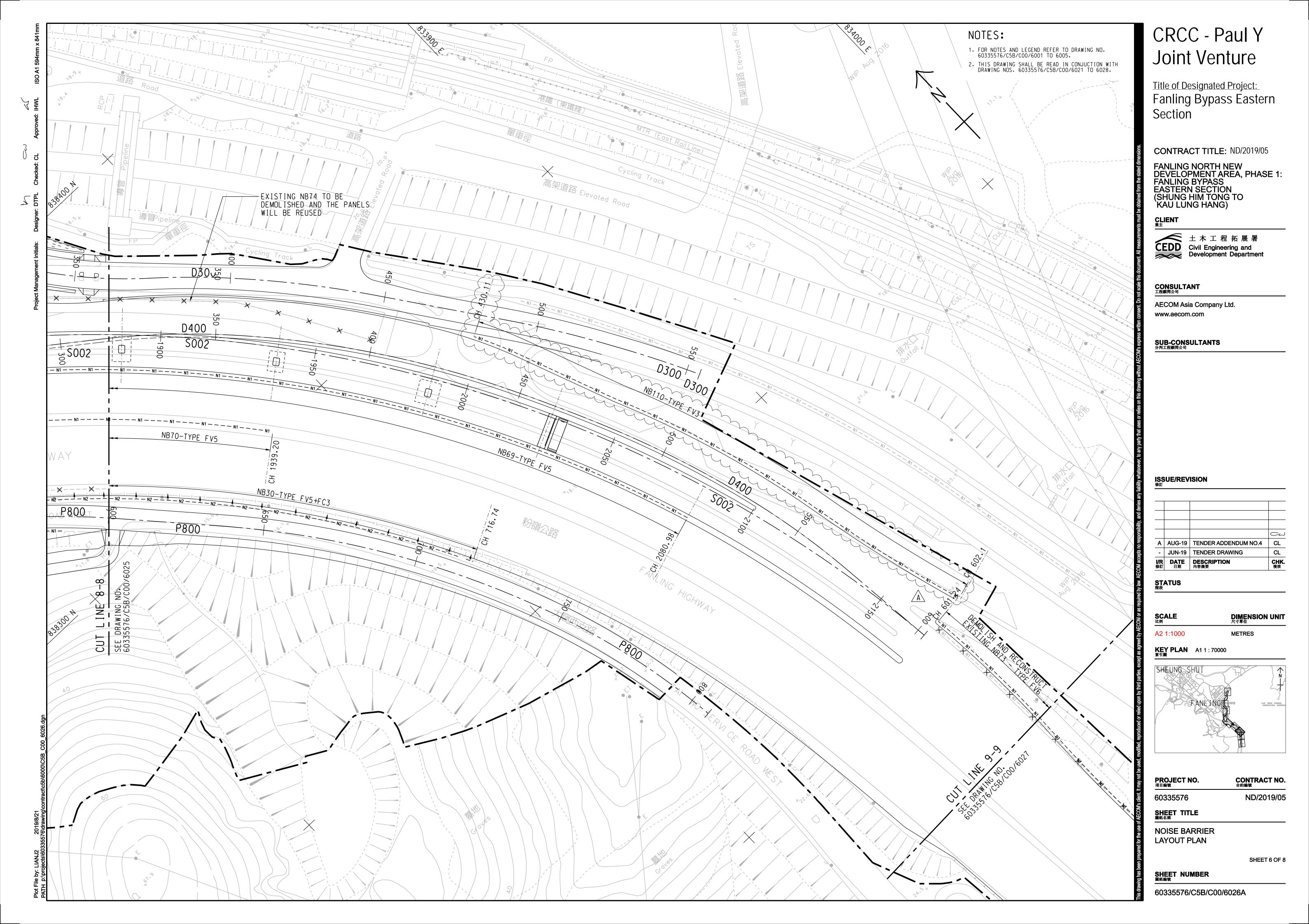


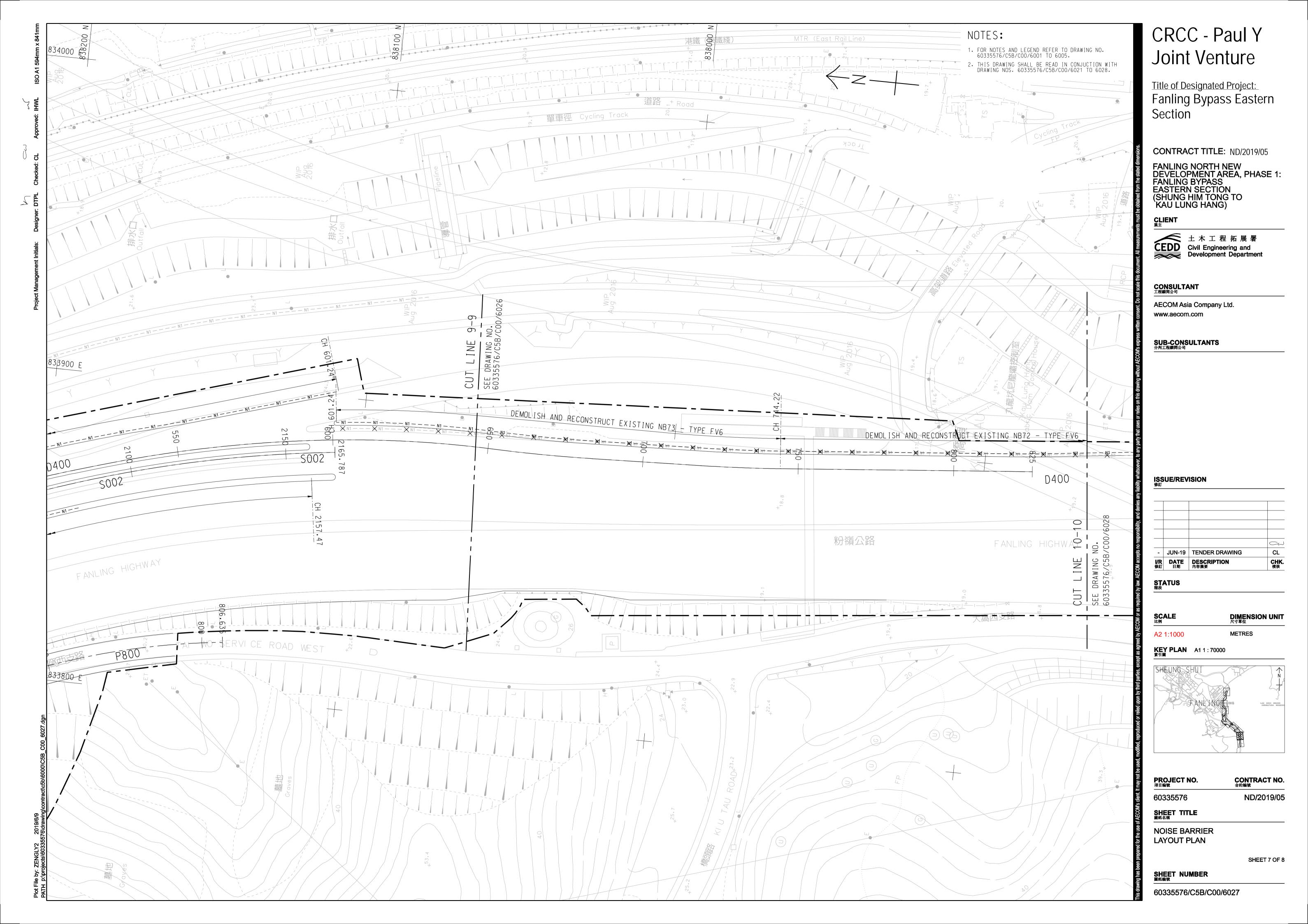


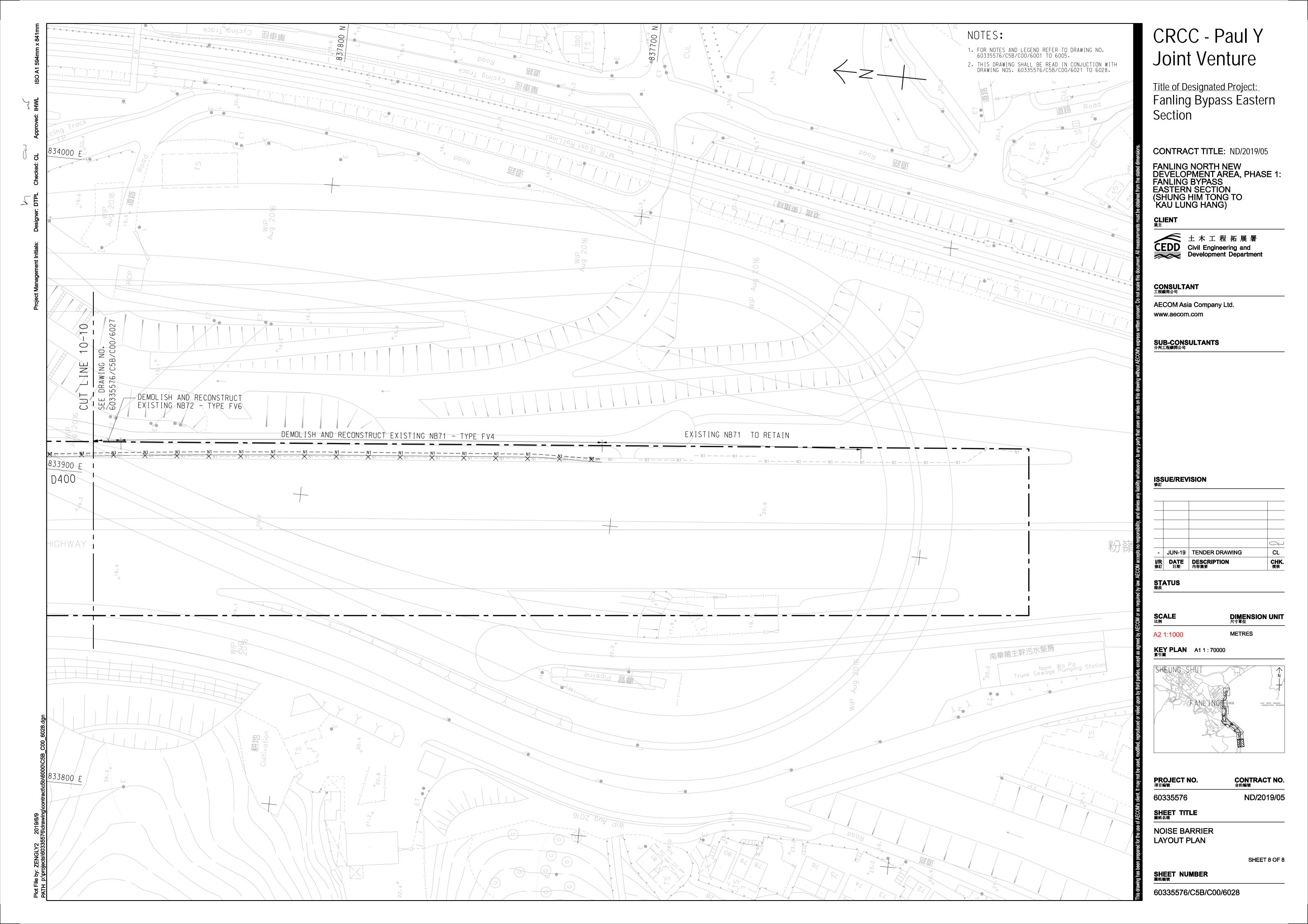




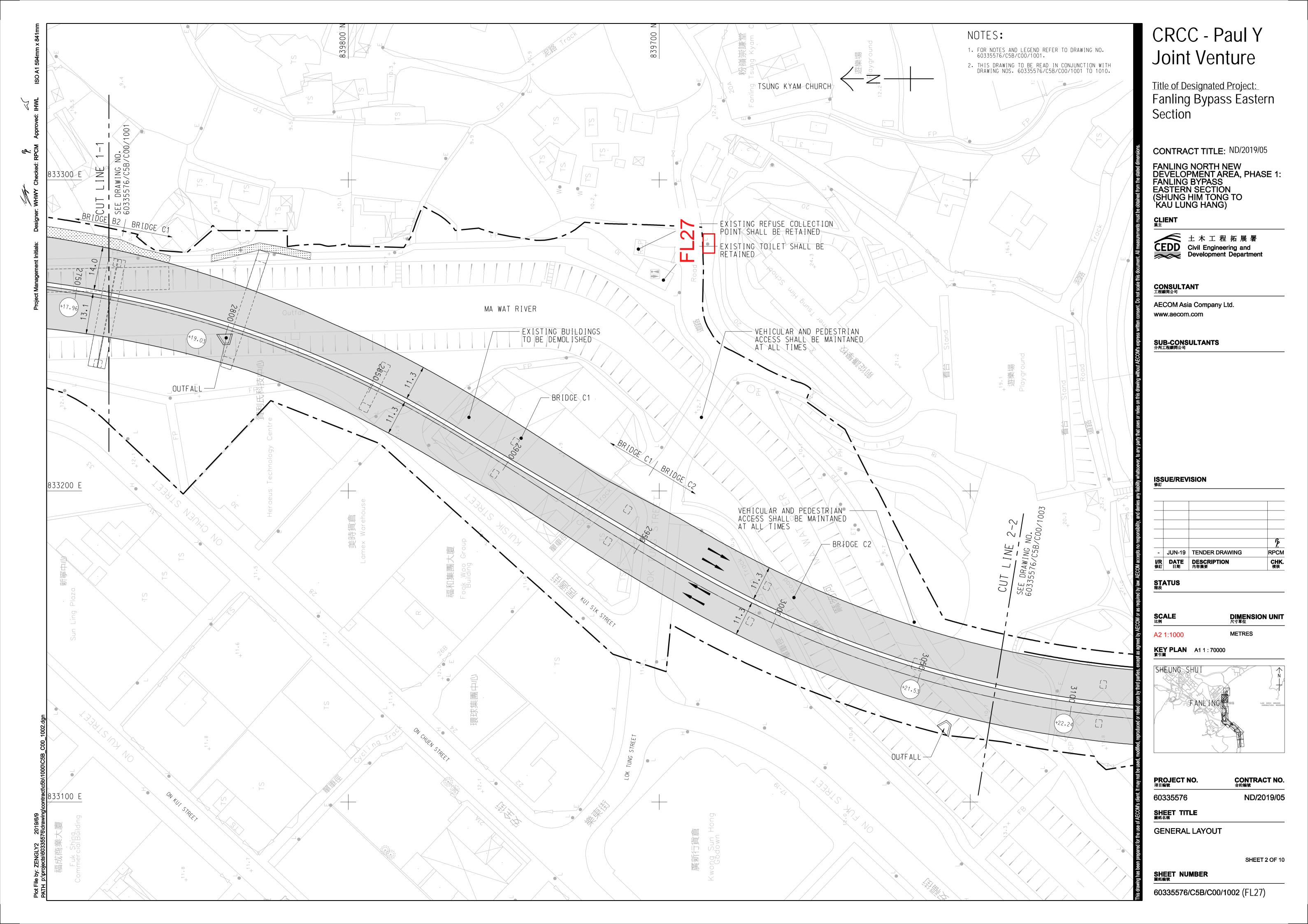


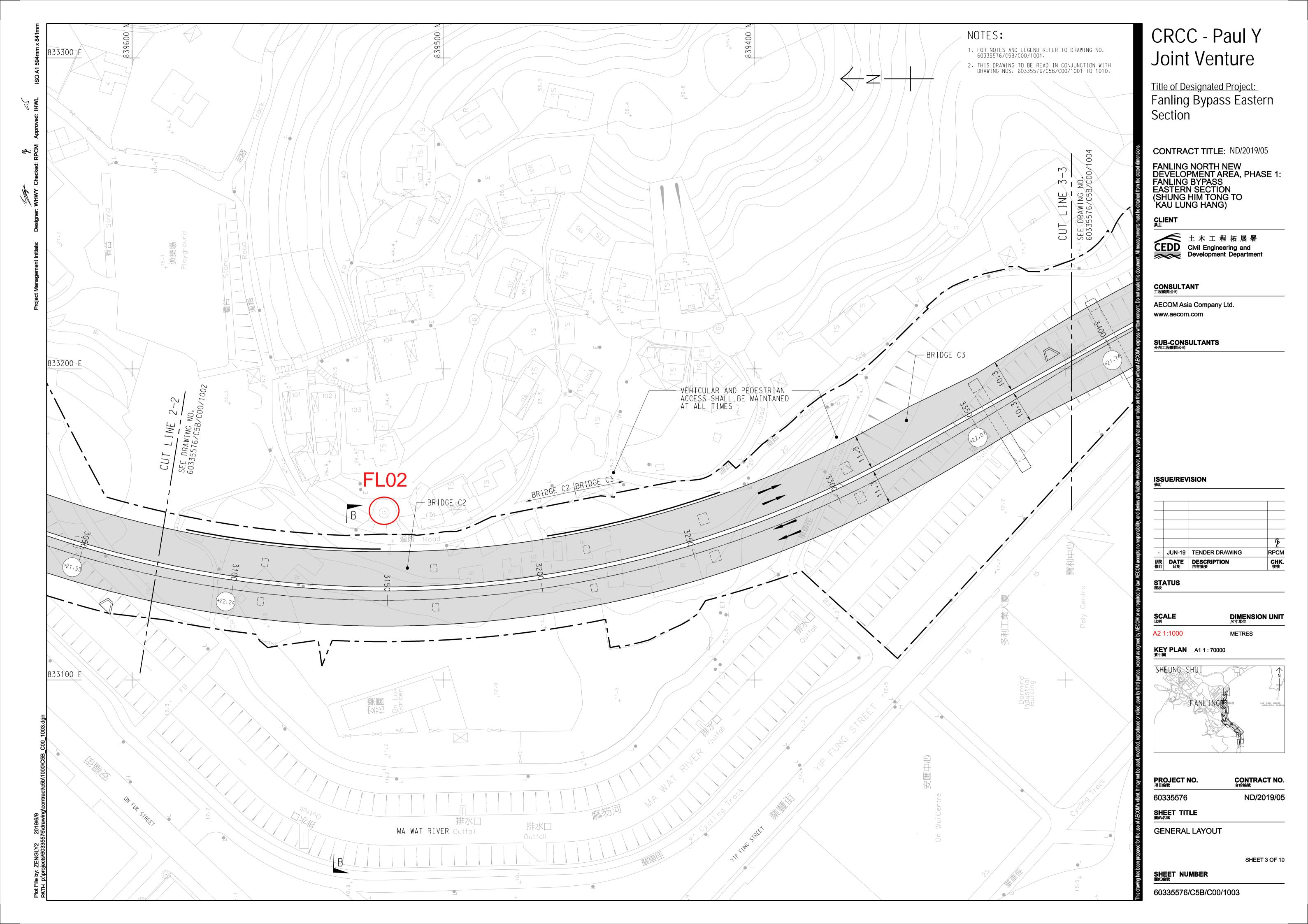


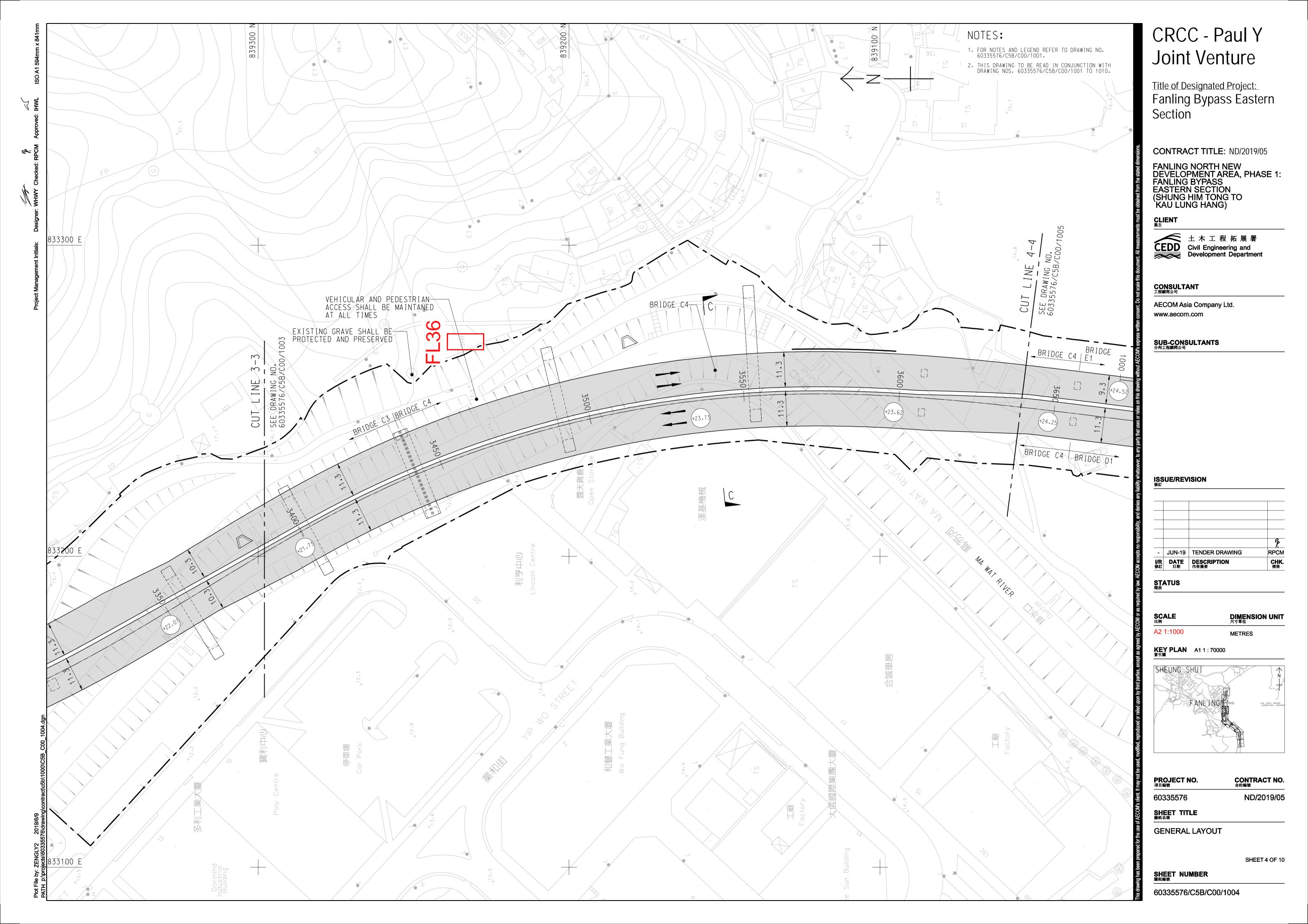


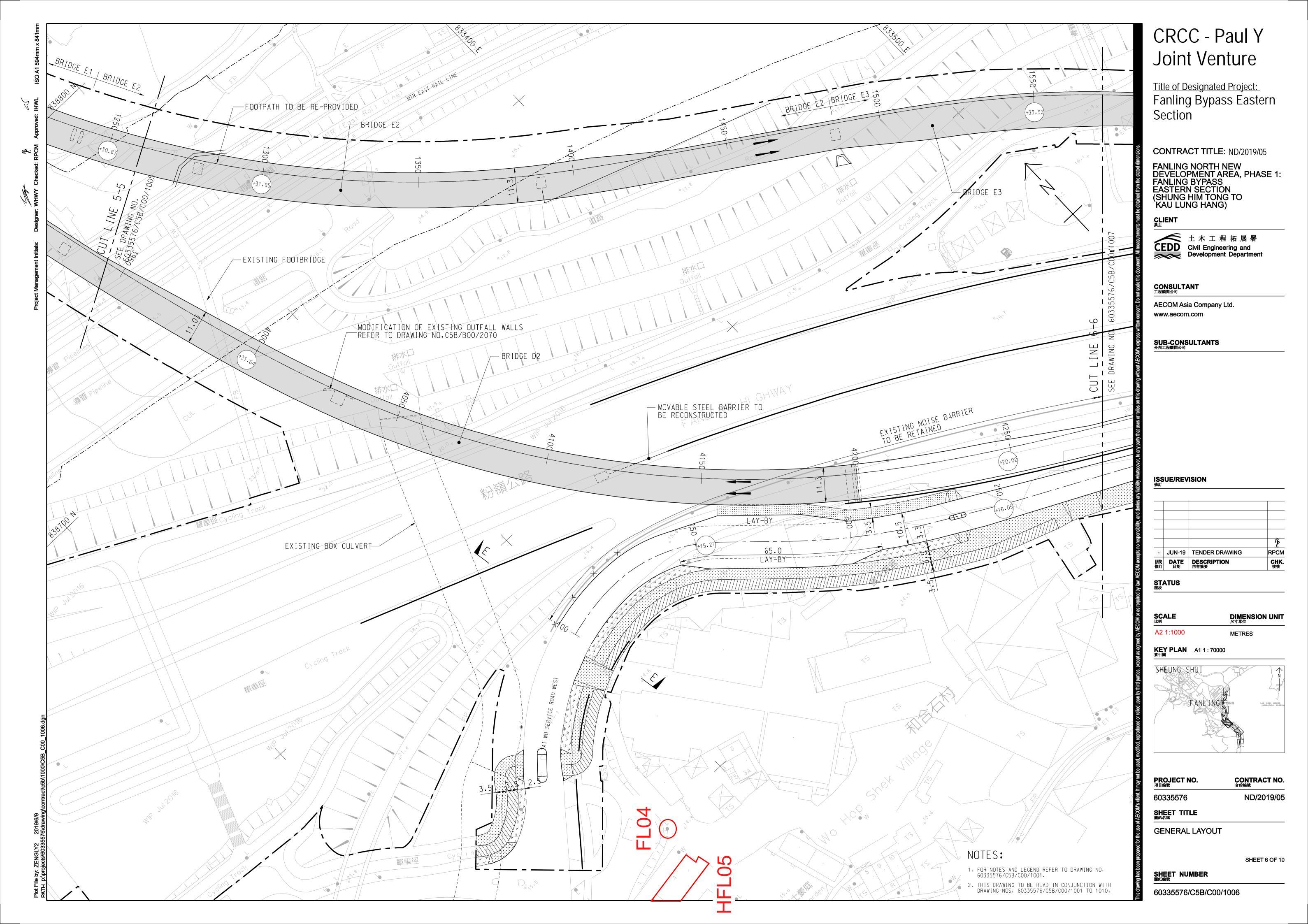


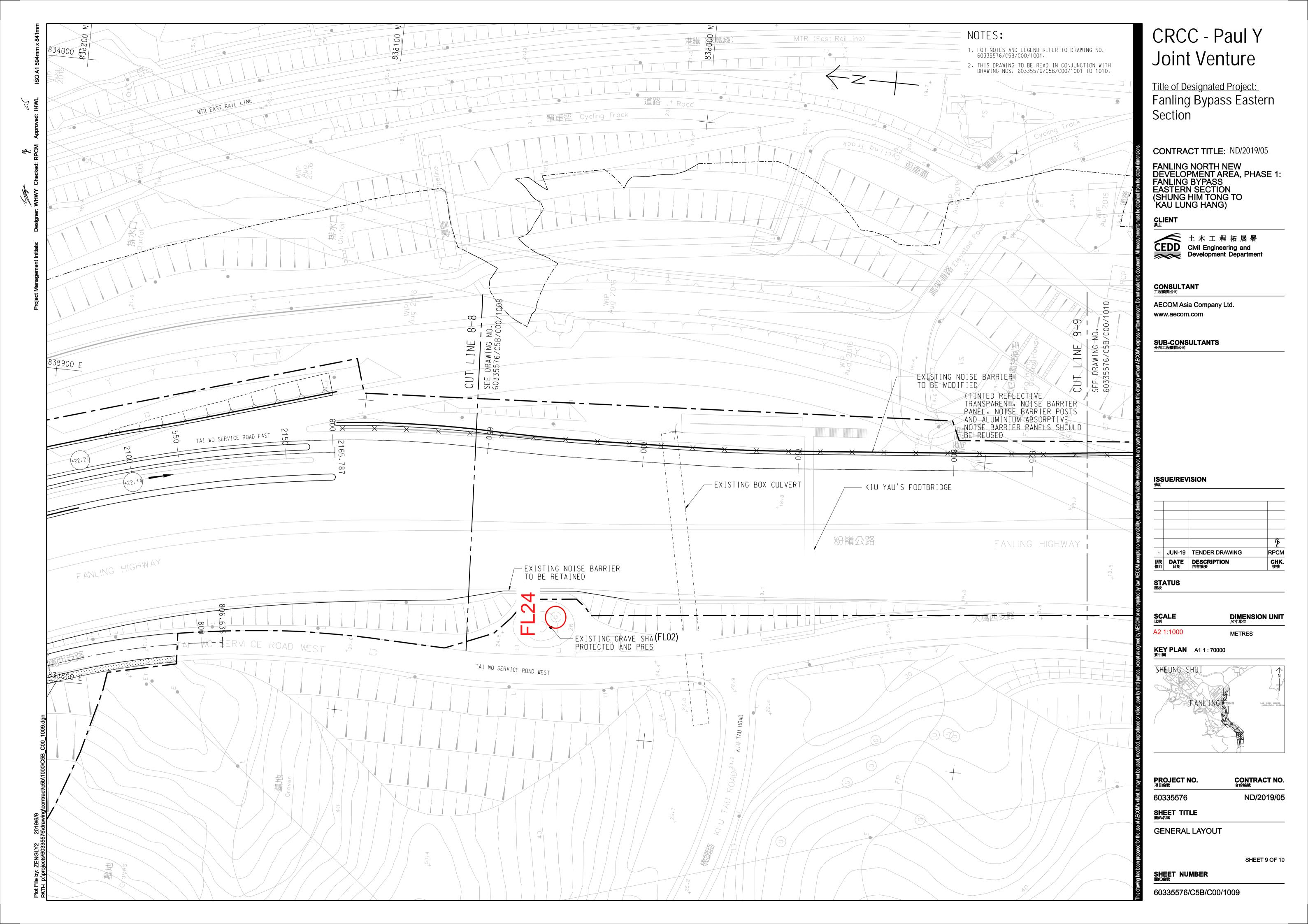
Layouts for "Locations of condition survey and vibration impact assessment"

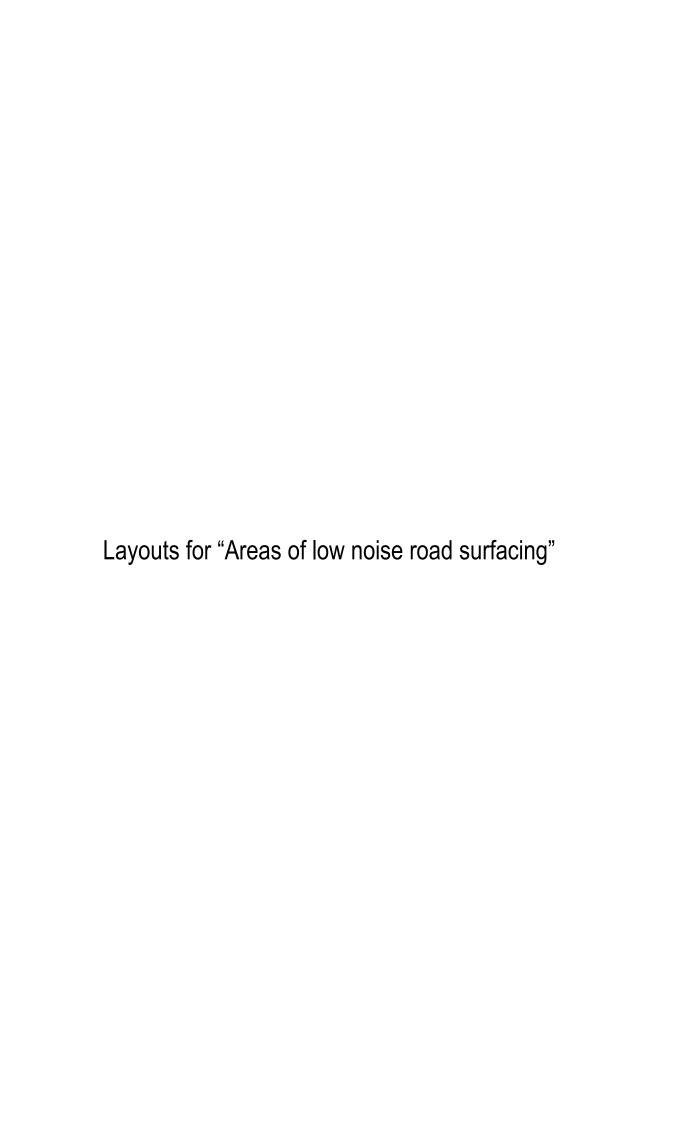


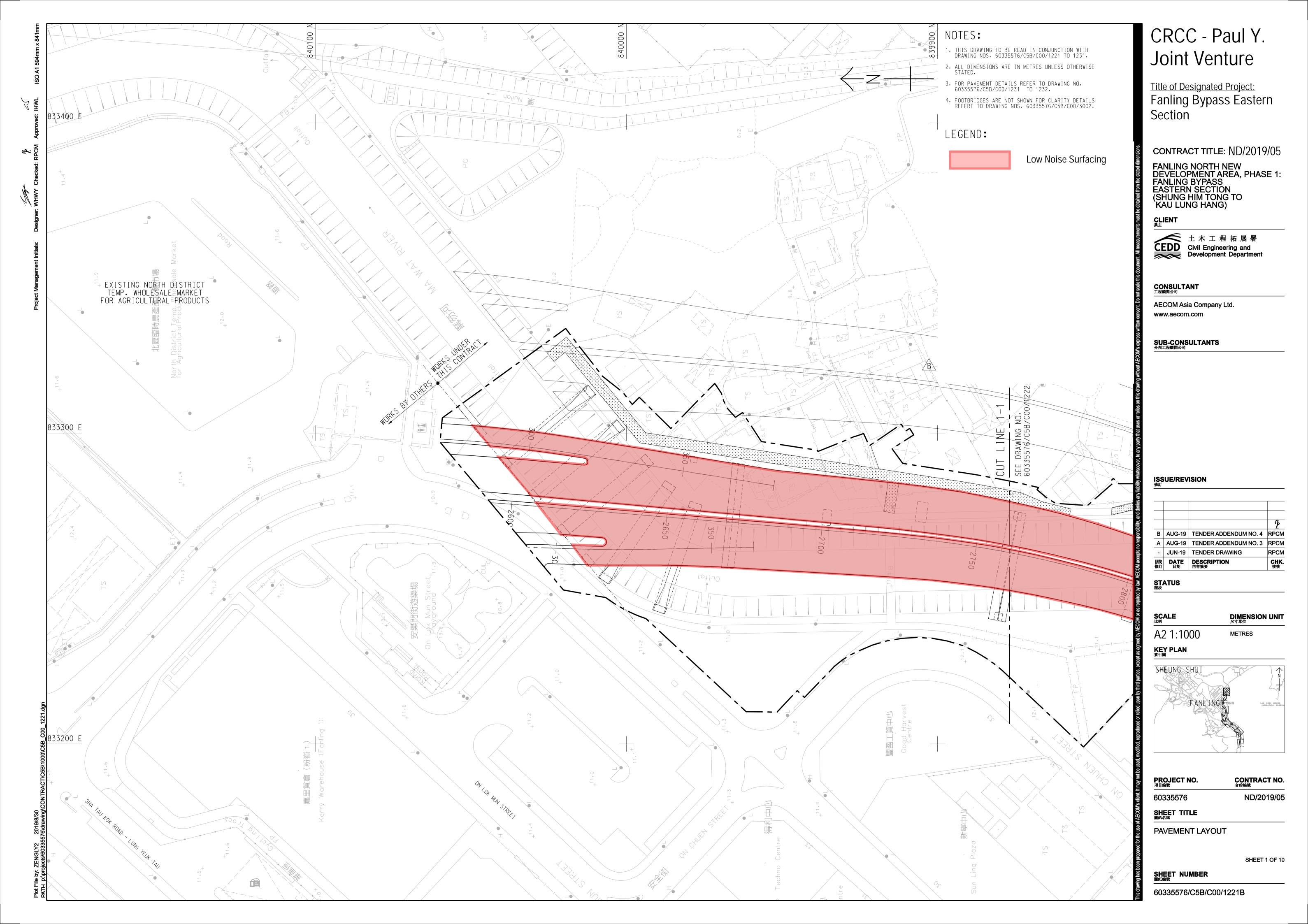


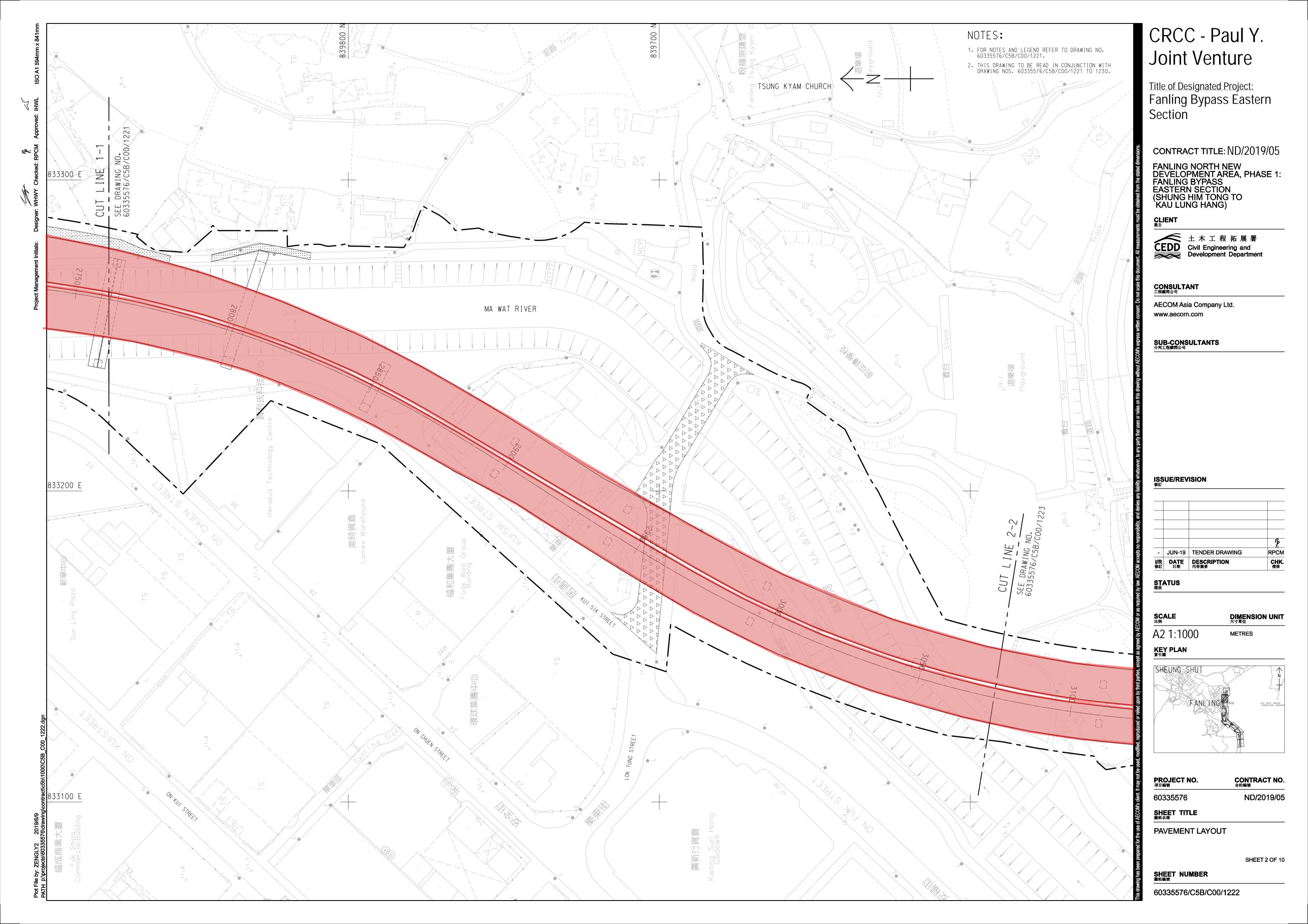


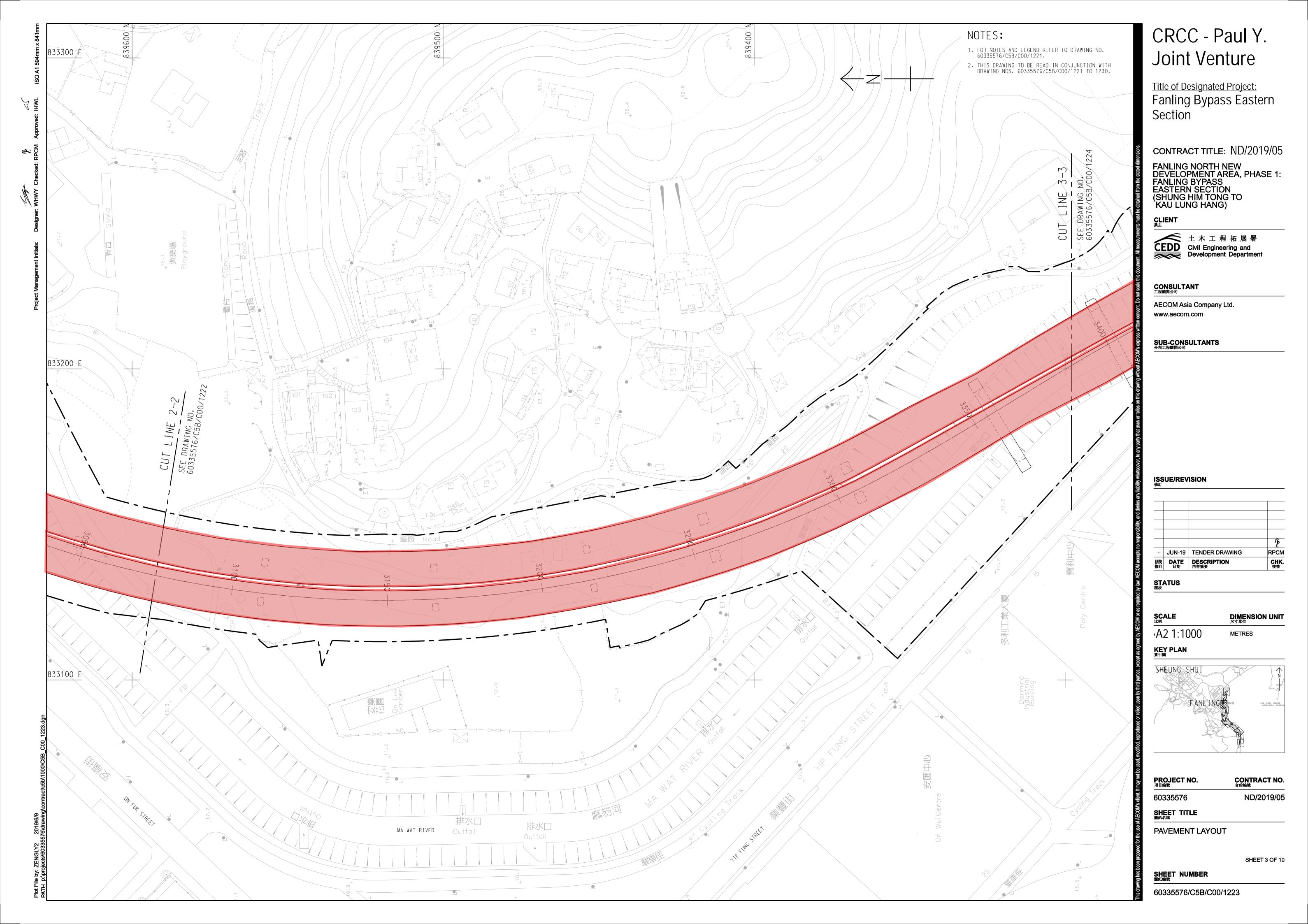


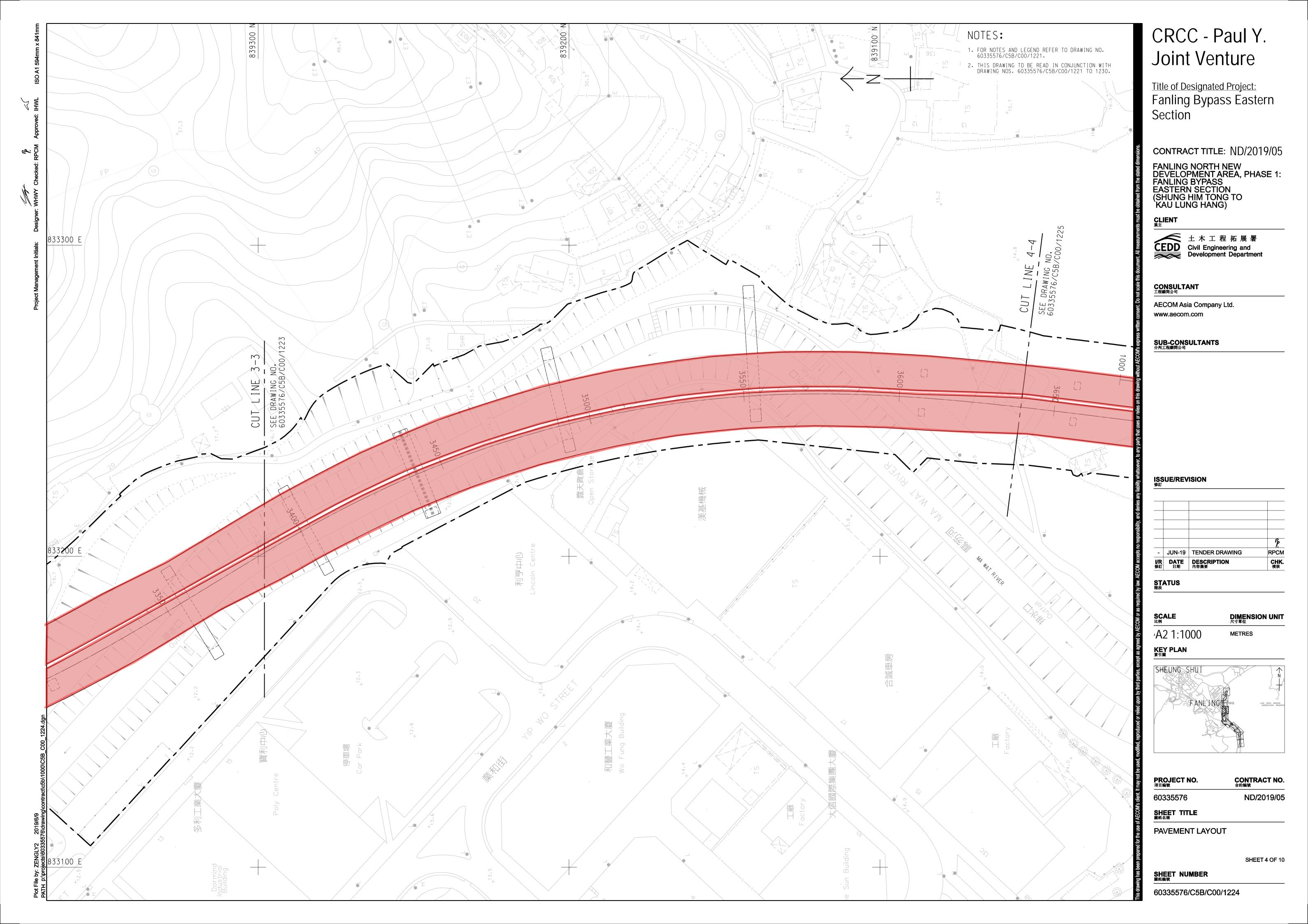


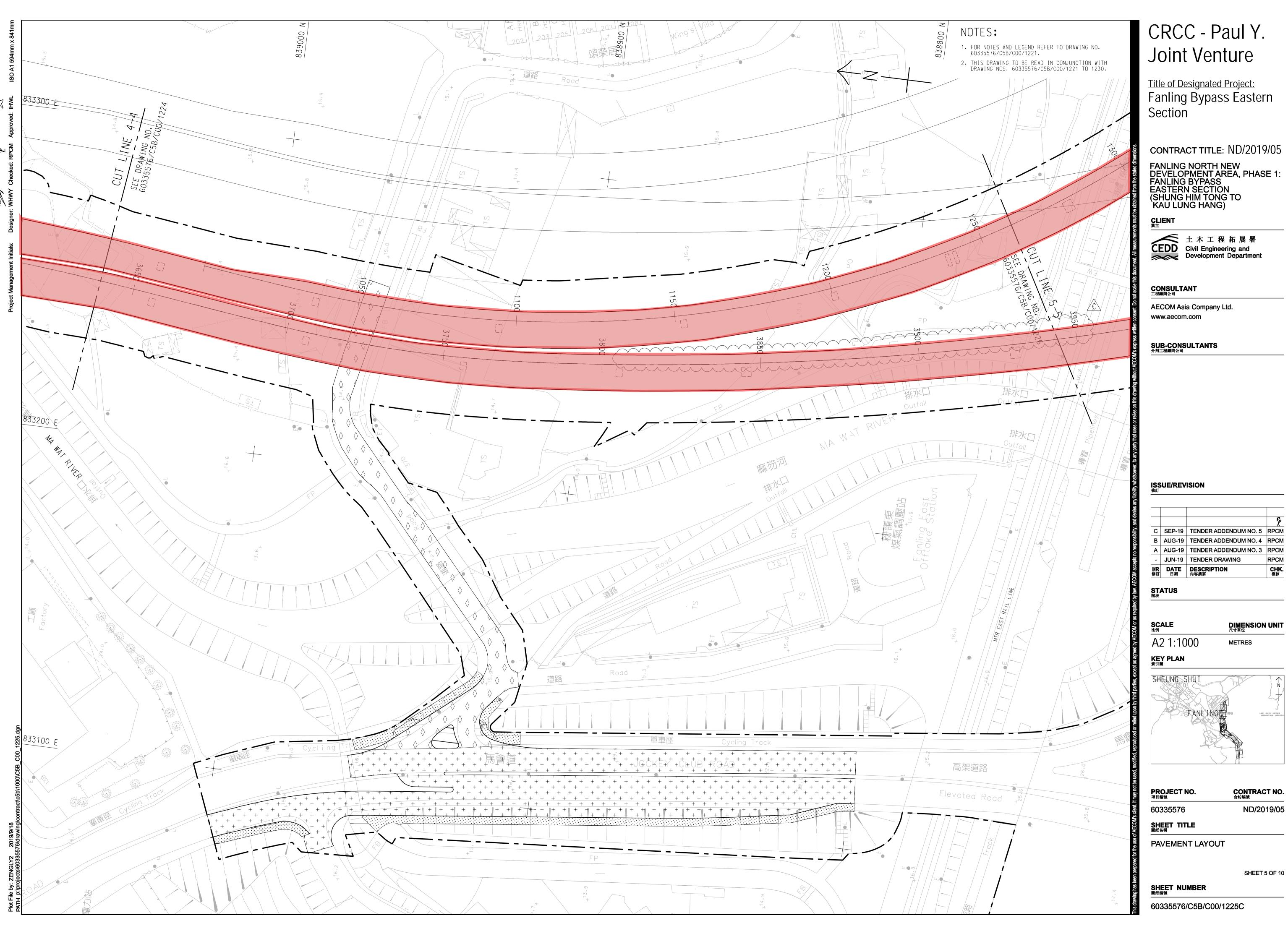




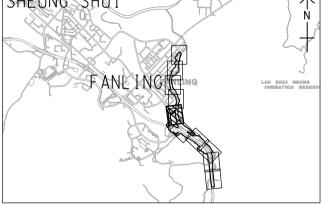








			P
С	SEP-19	TENDER ADDENDUM NO. 5	RPC
В	AUG-19	TENDER ADDENDUM NO. 4	RPC
Α	AUG-19	TENDER ADDENDUM NO. 3	RPCN
-	JUN-19	TENDER DRAWING	RPCN



CONTRACT NO. ^{合約編號} ND/2019/05

